REINDAHL PARK MASTER PLANNING UPDATE EFFORT



Please sign-in using the sign-in sheet by the door and take an iClicker with you to your seat.

If you wish to speak, please write your name on the small pieces of paper located next to the sign-in sheet.

Public Meeting #1
East Madison
Community Center
8/30/2022

INTRODUCTION

Adam Kaniewski, City of Madison Parks Division

Ann Freiwald, City of Madison Parks Division

CJ Ryan, City of Madison Parks Division



WELCOME

Thanks for coming, we're looking forward to working with you to update the Master Plan for Reindahl Park! We want to hear your thoughts and ideas, so to make sure everyone has an equal chance to speak...

- We address all comments/questions during discussion periods and at the end of the presentation.
- No disparaging remarks about others' comments.
- If you are not comfortable speaking tonight, please call or email

TONIGHT'S GOALS

What is there now?
Review of existing park uses and history

What are we talking about?
Introduction to master planning process
Summary of survey results and public input

Public Input

- 1. Public Comment Period
- 2. Features Selections/Opinions
- 3. Strategies and Vision Themes

Now what?

Gathering public input/comments, preparing draft plan(s), follow-up public information meeting

CLICKERS — REAL TIME POLLING

- Push orange button to turn on
- •When poll is opened, choose response with A-E buttons
- •Display will show a "√" when your response is received
- •You can change your answer until the poll closes



Troubleshooting:

- •Display says "Closed" Poll is closed
- •Clicker isn't working Push power button to turn off; turn on again
- •Clicker still isn't working push and hold power button for two seconds, then press A twice to reconnect to receiver.
- •Clickers turn off after 10 minutes; Push power button to turn back on.



WHAT IS YOUR ZIP CODE?


A. 53704

B. 53714

C. 53716

D. 53718

E. Other



WHICH PERSON IS AMUND K. REINDAHL?

_

В.

C.

D



WHAT WAS THE NAME OF THE SCHOOL LOCATED HERE?

(DEMOLISHED IN 1994)

- A. East Madison
- B. Sunnyside
- C. Truax
- D. Parkside
- E. Sunnyside Up

HISTORY

1946

Land donated to the Town of Burke from Amund K. Reindahl's Will

1956

Land annexed from the Town of Burke to City of Madison

1967 Park dedication

1967-Present Park development from: The Madison Sun Sept 29, 1967

Dedication Held September 13 for Reindahl Park





TAKING PART in the program were Madison Parks Superintendent James Marshall, Alder man Stan Prideaux, and Reverends J. L. Byrnes and Hector Gunderson.

SUNNYSIDE SCHOOL pupils at the dedication

H. Davies named the members of the first park board from the Town of Burke who worked with the Town and Country Garden Club in Full of enthusiasm we unanimous-


The Amund Reindall Park de-Júcation was held Wednesday, Ser Land William Rendert e-tember 13, with several hundred persons in attendance, including and the persons in attendance, including the set of the children from the adjacent Sunnyaide Schot Reindall in 1964. Park Wedth. The work gas understead was manual Reindall in 1964. Park with the Madison Parks De-tection of the Service of t

Amund Reindahl: The Farmer Who Saved His Land for the Children

THROUGH THE YEARS...

1937 1955 1968







THROUGHTHEYEARS...

1976 2000 2014









HOW LONG HAVE YOU LIVED IN YOUR NEIGHBORHOOD?

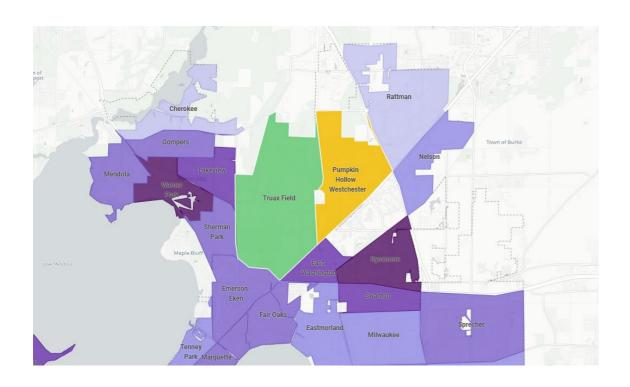
A. Two years or less

B. Three to five years

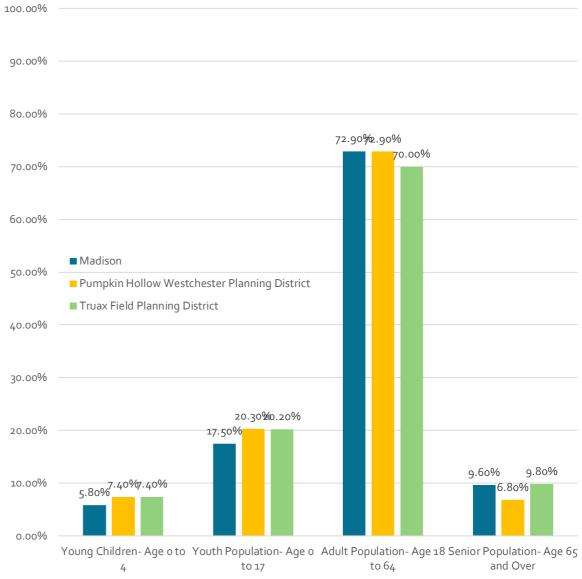
C. Five to 10 years

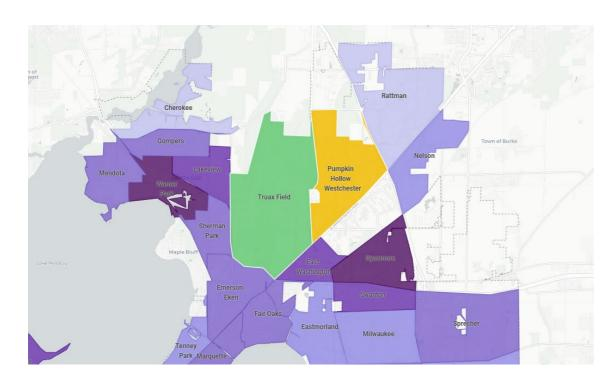
D. Ten years or more

E. I was born in this neighborhood

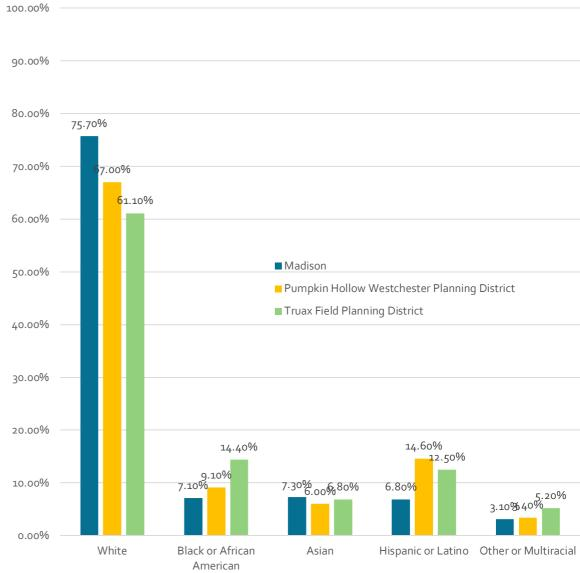


Age Demographics





Race and Ethnicity Demographics

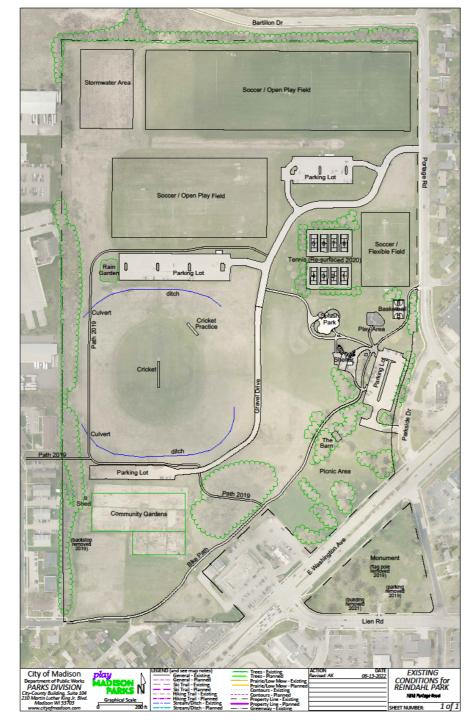


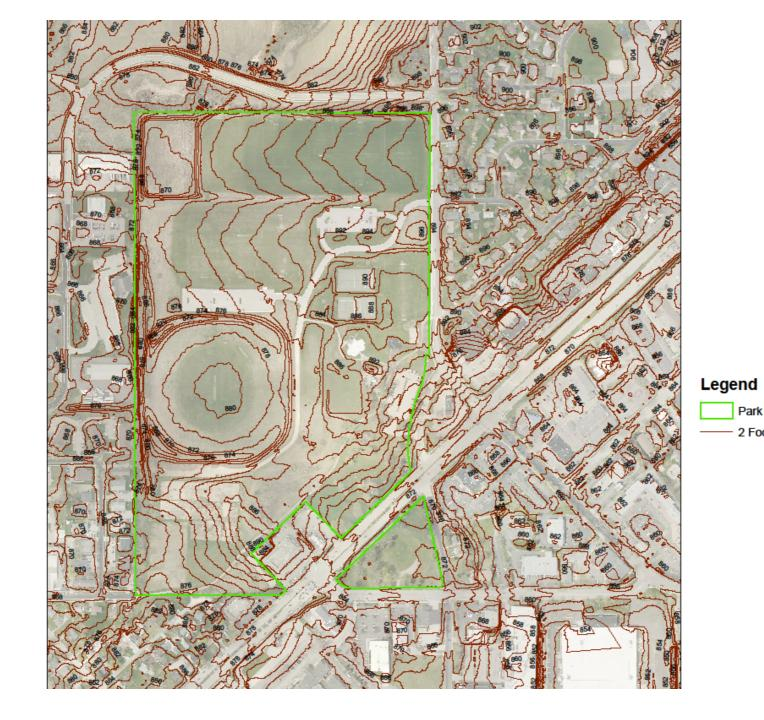
EXISTING CONDITIONS

- Aerial
- Existing Uses
- Topography
- Soils
- Surrounding Area Park Amenities



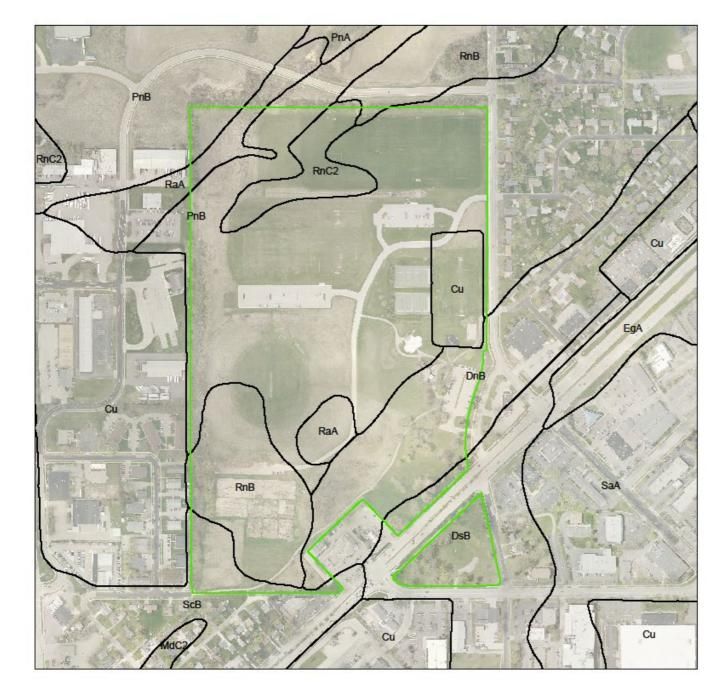
G





Park Boundary

2 Foot Contours



Legend

Park Boundary

Soil Boundaries

ScB St. Charles Silt Loam
RnB Ringwood Silt Loam
RnC2 Ringwood Silt Loam
RaA Radford Silt Loam
DnB Dodge Silt Loam
DsB Dresden Silt Loam

PnB Plano Silt Loam

Cu Cut and Fill Land

SURROUNDING AREA PARK AMENITIES



MASTER PLANNING

What is it?

A master plan:

- ols a forum for public input
- Provides a common vision for future management/development of a property through a public consensus building process
- OAnalyzes site inventory and suitability (What is there now and what can we do with it?)
- Provides programming (aka activities), development, and resource protection recommendations

Questions answered by a master plan: What is going to happen, where-ish, when-ish, and about how much will it cost?

A 10,000 foot view!

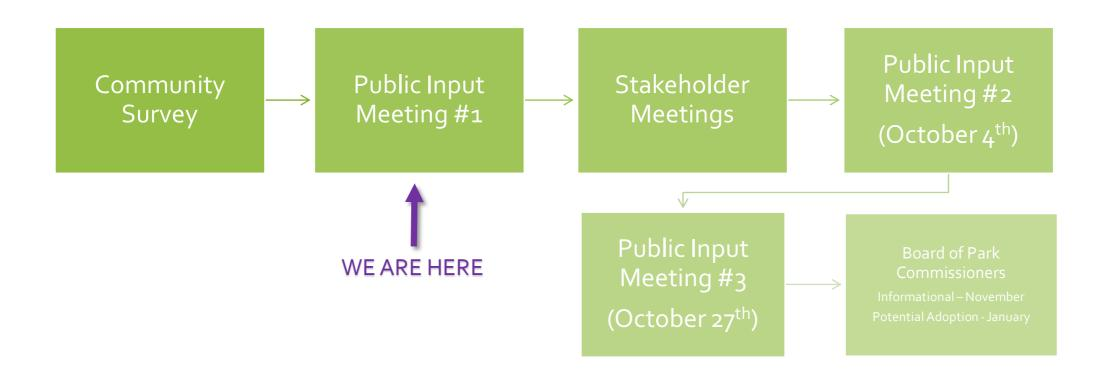
MASTER PLANNING

A master plan does NOT:

- Specify specific materials or finishes
- Designate exact locations
- Include a planting plan or tree management plan
- Contain construction drawings (which include information like dimensions, colors, products, quality requirements, etc.)

Questions NOT answered by a master plan: Who is going to build it, when (exact date), and how much will it really cost?

MASTER PLAN PROCESS



(158 RESPONSES)

Question 1 – Finish the sentence. I visit Reindahl Park to...

Top Responses

- Play or watch soccer 70
- Walk/Run/Bike 33
- Be in nature 20
- Play 16
- Use the splashpad 16
- Play Pickleball/Tennis 13
- Nothing (Safety Concerns) 13
- Garden 8
- Play Cricket 4
- Play Basketball 1
- Play Volleyball 1

Q2 What are some general themes you would like to see represented in the future vision for Reindahl Park?

better playground splash pad Shelter Keeping park Keep east side playground recreation cricket place see great Safety Access fields remain kids Family friendly

use children area city space Continued park welcome soccer fields natural soccer Bathroom community Reindahl Park families green space play safe nature enjoying garden group sports youth Cleaner improvements library community garden needs gathering space open

Q3 What are the current strengths of Reindahl Park?

also Lots green open shelter many garden trees soccer fields splash field Easy
good nice beautiful open spaces SOCCEr walking SiZE
fields splash pad SOCCEr fields green space
splash pad community Space playground park
cricket Large size location location family lot well area shade
S tennis great cricket field Sports splash community gardens access
kids accessibility tennis courts mature trees use big

Q4 What are the current weaknesses of Reindahl Park?

times Lack restroom facilities public doesn't run playground equipment Soccer fields

Crime lot old Safe also lack children enough dangerous Space loitering

playground scary go outdated parking lot facilities

bathroom know Shelter utilized park many use dark

areas city people cars feel safe near soccer fields

homeless kids activities security restrooms way made amenities

safety close Drug general fields safety concern bike drug dealing feel Drug use Access

Q5 What opportunities exist to improve Reindahl Park?

courts bathroom facilities many gatherings lot Bringing Safety allow SOCCET large NEW nice trees ball USE addition place Madison Community know

soccer fields kids space Clean library fields area

close park make shelter city better basketball courts

improve opportunities great East add love playground gardens bathrooms near Imagination Center events See live Safe also family community center need far east side increase

Q6 What concerns do you have regarding the future planning for Reindahl Park?

think parking lots sports fields play maintain hope safe back see kids City place trees decisions soccer neighborhood concerned really making sports use input will happen park want people important community feel safe needs future library continue space limited None field Safety actually soccer fields improved building great keep want see still family

Q7 What are important considerations for Madison Parks to keep in mind as part of this planning process?

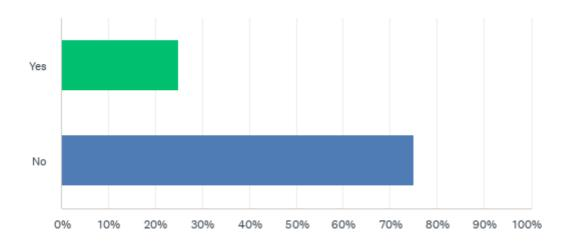
Madison live area many keep mind make will area new library included space

plants families Madison Parks use Please needs help park

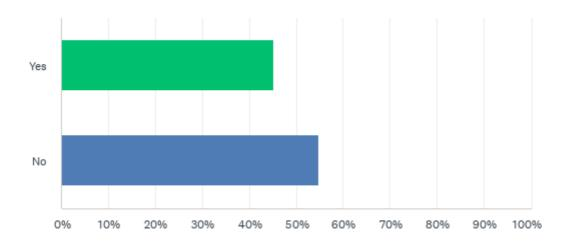
take Keep Making sure people Reindahl safe create

community serve trees Safety kids green spaces facilities keep trees soccer fields

Q8 Are you a member of an organized club or group that uses athletic facility space at Reindahl Park? If yes, please specify which club or group.



Q9 Is your child a member of an organized club or group that uses athletic facility space at Reindahl Park? If yes, please specify which club or group.



PUBLIC INPUT



REINDAHL PARK & ENVIRONS: IDEAS FOR THE 2020 MASTER PLAN REVISION

By Friends of Reindahl Environs (FORE)

DRAFT D v.20JAN2019

PARK

- 1. Dedicate at least 50% for Nature
- 2. Increase native critters and trees (including edible fruit and nut trees)
- 3. Use plantings, berms, arbors, etc. to protect natural areas and walking paths from intrusions (views, noise, lighting, etc.) on users' experience, by traffic, community gardens, playing fields, other recreation facilities, etc.
- 4. Maximize reduction of impervious surface reduction: no new roads; consider reducing roads/parking
- 5. Natural hydrology, with 100% stormwater stay-on
- 6. Maximize dark sky (e.g., end Wendy's night security light pollution near Woods)
- 7. Expand prairie/meadows: Pollinators (beehives / honey); Monarch corridor
- 8. Paths west and north of Woods (NOT in Woods); reroute path east of Woods between Woods and community gardens; plant trees to restore eastern section of Woods and screen trail/park from retail and water pumping station east of the Woods.
- 9. Redesign/construct all trails/paths: more organic, non-linear; non-fossil fuel surfaces
- 10. End pesticide usage and mowing by field sports teams/sponsors
- 11. End neighboring residents' encroachments in park and public ROWs
- 12. Eliminate sources of litter from adjoining areas

ENVIRONS

- 13. Connect to re-wilded county land north of Bartillon Rd and south of Rieder Rd: prairie/meadows, trails/paths (no group/congregation facilities), stormwater infiltration (no large bird attractant/congregation). Option: Solar PV w/pollinator habitat beneath.
- 14. Eco-connections to Reindahl Triangle, Sandburg Woods, Starkweather Creek Parkway, and wetlands complex east of HWY 51 and north of Rieder Rd., Cherokee Marsh, Sycamore Park (and East Branch of Starkweather Creek)
- 15. Eco-community landbridges or underpasses across HWY 51 and HWY 151.

REINDAHL/PORTAGE RD LIBRARY/FACILITIES (shelter, playground etc)

- 16. Whether stand-alone or condo, adjacent to park rather than in it (with visibility on HWY 151)
- 17. No site prep until 2020 park Master Plan public process has been completed
- 18. Meet Living Building standard (energy-positive/carbon-negative, etc.)
- 19. No mature trees destroyed; net increase in trees.
- 20. Repurpose Parkside Drive, ending Portage/East Washington through-road use.
- 21. Build over the existing parking lot for the park shelter.
- 22. Consider replacing or encasing the current Brutalist concrete park shelter with a more community-friendly and locally-grounded design (e.g., like the Tenney Park shelter

PARK AMENITIES

- 23. Relocate/reduce soccer playing fields if necessary, to allow more nature
- 24. Add X-C ski loop/trail
- 25. Treetop canopy viewing/education platform or elevated walkway
- 26. eBikes rack
- 27. Public art/sculpture
- 28. Commemorate former Sunnyside Elementary School (where Wendy's and strip mall are now located)
- 29. In developed areas of the park, consider signature colorful native plantings that can be extended across the neighborhood, building community and enhancing aesthetics (example: http://www.ny4p.org/the-daffodil-project)

NOTE: If library is built in park, it can't be built with housing above using the the condo approach (as part of a mixed-use development, e.g. like Pinney and Sequoya PLs). Consider these several sites: Arby's, Wendy's, Einstein Bagels/FedEx/Men's Wearhouse strip mall, or Office Depot sites, with donation, land swap, or acquisition.

PUBLIC INPUT LISTENING PERIOD

We will randomly draw 10 speakers to speak during this period

Speakers are limited to 2 minutes

If you name is not drawn but you wish to share your comments, staff will be available to listen to your comments after the meeting.



Chapter Two: Guiding Lenses

In alignment with the *Imagine Madison Comprehensive Plan* update, the Park and Open Space Plan investigates how to improve Madison Parks through the lenses of equity, public health, adaptability and sustainability. The definition of each lens was defined as part of the process of developing the Comprehensive Plan.

The four icons below are used throughout this plan to identify recommendations that may be associated with one or more of the plan's guiding lenses. The purpose of this chapter is to review these lenses and discuss their relevance to park planning. Lenses provide an opportunity to think in-depth of the ideals that Madison Parks strives to achieve and to inform the dialogue of these large goals in context of limited resources, balancing objectives, and occasionally competing priorities. The following discussion describes these goals and reviews why and how they relate to the Park and Open Space Plan.

In this Chapter

Equity



Equity: The inherent worth of each individual in Madison should be esteemed and fostered, enabling them to reach full potential.

Public Health



Public Health: The access and contribution to mental and physical health of a community.




Sustainability: Management of resources to promote welfare and equity for current and future generations.

Sustainability & Adaptability



Adaptability: Preparedness and ability to respond to and recover from hazards and threats with minimal damage to safety, health, security, and the economy.

Conclusion



VISION

GOALS



MANAGEMENT Activities or actions that align with SMART criteria and help achieve specific **OBJECTIVES**

A description of the desired end-state or ideal long-term accomplishment that a project would like to see occur.

(This is the big idea)

Formal statements of the impacts you hope to achieve.

(This is specifically <u>what</u> we're going to do)

goals.

(This is <u>how</u> we're going to do it)

NEXT STEPS

- Gathering public input
 - Be sure to contact us with comments
 - Madison Parks will analyze public input and site conditions
 - What do residents want and what can the site provide?
- Public Input Meeting #2
 - October 4th
 - Conceptual plans will be presented for public review!

Watch the City Parks "Project Portal" website for the Community Survey and project updates! www.cityofmadison.com/parks/projects/reindahl-park-master-plan-update





Don't forget to return your clicker to us!

COMMENTS?

If you wished to speak, but were not able to, staff are available to listen to your comments. You may also email or call with your comments if you cannot stick around.

CONTACT US:

ANN FREIWALD

OFFICE: (608) 243-2848

EMAIL: AFREIWALD@CITYOFMADISON.COM

