City of Madison

DEPARTMENT OF



Transportation Demand Management Program

Prepared by the State Smart Transportation Initiative, UW-Madison, & the City of Madison Department of Transportation



Preparers

Trent Schultz City of Madison Philip Gritzmacher City of Madison

Charuvi Begwani State Smart Transportation Initiative Saumya Jain State Smart Transportation Initiative

Administration

Mayor Satya Rhodes-Conway Deputy Mayor Katie Crawley
Deputy Mayor Christy Baumel Deputy Mayor Reuben Sanon

Transportation Commission

Ann Kovich (chair)

Alder Juliana Bennett

Alder MGR Govindarajan

Alder Parhara Harrington McKinnov

Nicki Vander N

Alder Barbara Harrington-McKinney Nicki Vander Meulen
Alder Dina Nina Martinez-Rutherford Darrin Wasniewski
Pepe Barros Robbie Webber

City of Madison Staff Team

William Bremer

Zia BrucayaSean MalloyStefanie CoxHeather StouderEric HalvorsonSabrina TolleyTom LynchMatt Tucker

Table of Contents

1.	INTRODUCTION	1
	1.1 – Planning for Transportation Demand Management in Madison	1
	1.2 – TDM efforts in Madison	4
	1.3 – Advantages of a citywide TDM program and ordinance	7
	1.4 – National best practices	7
2.	TDM PROCESS	8
	2.1 – Step 1: Determine Applicability	8
	Considerations for Mixed Use and/or Multitenant Developments	. 10
	2.2 – Step 2: Determine TDM Requirements	. 10
	2.3 – Step 3: Create and Submit TDM Plan	. 16
	2.4 – Step 4: Implementation, Reporting and Monitoring	. 18
	2.5 – Applicability of TDM Requirements to Existing Properties	. 18
	2.6 – Appeals Process	. 19
ΑF	PENDIX A: TDM MENU & MEASURES	. 20
	A.1 – Active Transportation	. 20
	A.2 – Transit	. 21
	A.3 – Parking Strategies	. 22
	A.4 – Shared Mobility	. 23
	A.5 – Information	. 24
	A.6 – Delivery	. 24
	A.7 – Land Use	. 25
	A.8 – Employer Policy	. 26
	A.9 – Other	. 26
	PENDIX B: HYPOTHETICAL PROJECT EXAMPLES	
	B.1 – Residential Use	
	B.2 – Employment Use	. 29
	B.3 – Commercial Use	. 31
	B.4 – Mixed Use	. 33
	PENDIX C: Use Categories and Standards	
1.	Residential Uses	
2.	Employment Uses	. 36
3.	Commercial Uses	. 37
4.	Institutional Uses	. 38
ΔΓ	PENDIX D: TDM PROGRAMS IN OTHER CITIES	39

Table of Figures

Figure 1 - Annual Vehicle Miles Traveled in the US vs. Population Growth,	1
Figure 2 - Traditional Congestion Management vs. Transportation Demand Management Model	2
Figure 3 - East Washington Avenue During Peak Rush Hours	2
Figure 4 - Relevant planning goals and strategies in Madison	3
Figure 5 - Means of transportation to work in Madison	4
Figure 6 - Purpose of TDM and community benefits	4
Figure 7 - TDM references in Madison's Zoning Ordinance	5
Figure 8 - TDM at the University of Wisconsin – Madison	6
Figure 9 - Round Trip, GMMPO's Ridesharing Program	6
Figure 10 - Existing TDM programs reviewed	8
Figure 11 - Land Use Categories and TDM Applicability	8
Figure 12- TDM Plan Creation Tool	11
Figure 13 - TDM Requirements for Different Land Uses	12
Figure 14 - TDM Requirement Modifiers Based on Location	14
Figure 15 - Transit Service Base Points Based on Location	15
Figure 16 - TDM Measure Categories	16
Figure 17 - TDM Mitigation Measures	17
Figure 18 - Active Transportation Measures	20
Figure 19 - Transit Measures	21
Figure 20 - Parking Management Measures	22
Figure 21 - Shared Mobility Measures	23
Figure 22 - Information Measures	24
Figure 23 - Delivery Measures	24
Figure 24 - Land Use Measures	25
Figure 25 - Employer Policy Measures	26
Figure 26 - Other Measures	

Key Abbreviations

BRT: Bus Rapid Transit
DU: Dwelling unit

HOV: High occupancy vehiclesSOV: Single occupancy vehicles

TDM: Transportation demand managementTMA: Transportation management association

TOD: Transit-oriented development

VMT: Vehicle miles traveled

1. INTRODUCTION

1.1 – Planning for Transportation Demand Management in Madison

Over the past five decades, auto use, or Vehicle Miles Traveled (VMT) in the United States has grown at a rate three times greater than the population. As VMT increases, so do the challenges associated with increased auto use. Street networks have had to increase at a disproportional rate to satisfy the demand for travel. Similarly, motor vehicle emissions from transportation now are the greatest contributor to greenhouse gas emissions.

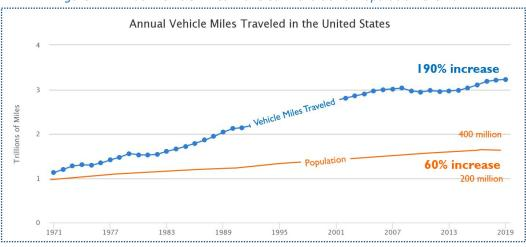


Figure 1 - Annual Vehicle Miles Traveled in the US vs. Population Growth^{1,2}

Traditionally, roadway network capacity has increased as new development and/or congestion occurs along a corridor. This method of transportation system management has led to increases in VMT that has outpaced population growth.

Growth in transportation network capacity can "induce demand" – a phenomenon in which adding roadway capacity makes commuting via single-occupant vehicle (SOV) an attractive option due to excess capacity in the network. This, in turn, enables development in undeveloped peripheral areas in a more disbursed, sprawling, low-density development pattern – as development on the urban edge seems more viable. Sprawling, low-density development patterns increases VMT, which can lead to congestion, creating the need for more roadway capacity.

Adding roadway capacity indefinitely to address congestion concerns is not practical for a number or reasons:

- Climate change is no longer a distant threat, but something that is occurring now. Additional VMT facilitates increase carbon emissions.
- Even with increasing reliance on electric vehicles, roadway capacity is a finite resource that cannot continually be enlarged.
- Financial capacity of local governments has decreased in recent years, making it more difficult to address the congestion and safety concerns associated with increasing VMT.
- Space for future roadway expansion is exhausted in many the places where it is most needed.
- Capacity expansions lead to wider, less safe places for users of active and public transportation and can foster less vibrant communities.

¹ Vehicle miles traveled. FRED. (2021, August). Retrieved August 2021, from https://fred.stlouisfed.org/series/VMT

² Bureau, U. S. C. (2021, August). *Historical Population Change Data (1910-2020*). Census.gov. Retrieved August 2021, from https://www.census.gov/data/tables/time-series/dec/popchange-data-text.html

Transportation Demand Management (TDM) seeks to reduce the number of SOV trips new and existing developments generate to right-size utilization of the existing transportation network, rather than continually increasing the capacity to accommodate additional motor vehicle trips.

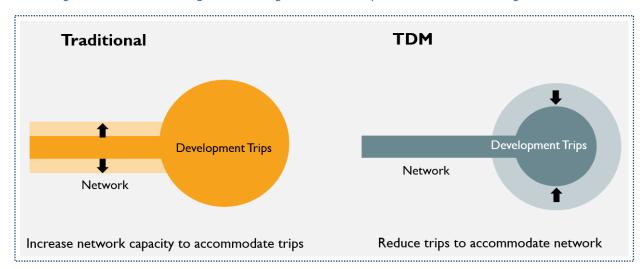


Figure 2 - Traditional Congestion Management vs. Transportation Demand Management Model

TDM is a package of information, policies, strategies and incentives designed to encourage users of the transportation system to reduce the number and length of SOV trips and consider more sustainable forms of transportation, such as public transportation and active transportation modes. A well-designed TDM program can optimize use of all transportation options and act as a counterbalance to the traditional incentives to drive, such a free parking and significant roadway network subsidies.



Figure 3 - East Washington Avenue During Peak Rush Hours

The need for a TDM program has been identified in numerous City plans including the "Imagine Madison" Comprehensive Plan, the "Madison in Motion" Transportation Plan that recommends administering a TDM initiative, and the latest Climate Forward agenda that pushes for sustainable, low-carbon transportation modes. Figure 4 cites specific references to the need for a TDM program.

Figure 4 - Relevant planning goals and strategies in Madison



CLIMATE FORWARD VISION (2021), ACTIONS:

#3. Continue to invest in transit and other low-carbon transportation modes.

Require new **development to incorporate features** that help future workers **get around without a car**.



COMPREHENSIVE PLAN (2018), STRATEGY 5 ACTIONS:

- c) Facilitate the creation of TMAs and implementation of TDM strategies to serve high-intensity development at Activity Centers and along transit corridors.
- d) Transition auto-oriented commercial areas into **mixed-use** activity centers



TRANSPORTATION PLAN (2017), PRIORITY RECOMMENDATIONS:

- 11. Develop a prototype TMA in Madison, at an appropriate area of the City, as a mechanism to organize individual employers and **administer TDM initiatives**.
- 12. Evaluate employer based **TDM measures** to increase the use of **alternatives to the SOV** and to reduce the need for parking.



SUSTAINABILITY PLAN (2011), GOALS:

Various transportation-related goals and actions that seek to expand and encourage use of **sustainable transportation choices** to enable mobility without a car and establish evaluation methods to **track usage** and goal achievement.

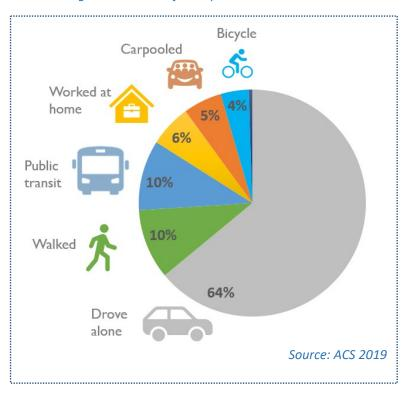


Figure 5 - Means of transportation to work in Madison

Roughly two-thirds of work-related commute trips in Madison are SOV trips (Figure 5). By encouraging alternative ways of commuting and discouraging new car travel, TDM policies can help preserve road capacity and limit negative impacts of system-wide traffic such as air emissions, noise, and congestion. TDM can also proactively address localized issues of public health and safety, livability, and multimodal access. It does this by improving sustainable transportation choices, infrastructure, and services. Further, the program can influence land use decisions and make the built environment more conducive to all modes of transportation.

Mitigate VMT

Support Equitable Transportation Options

Reduce Congestion Travel Delay & Address Public Safety Impacts

Air Emissions

Figure 6 - Purpose of TDM and community benefits

1.2 - TDM efforts in Madison

Through its development review process, Madison requires some TDM-related measures – including bike parking and direct pedestrian access to all new developments – outside of the adopted TDM ordinance. Before the adoption of the TDM ordinance the City required TDM-related measures for certain development projects, but TDM measures

were not consistently applied citywide. Under the City's land use ordinances, TDM measures have been required for conditional uses, planned developments, big box stores, and projects within master planned zoning districts. However, past TDM-related requirements and policies lacked consistent standards and predictable application. TDM plans and measures were previously required on an ad hoc basis, at the discretion of City staff and/or committees/commissions. This at times created an unequal and unpredictable environment for developers. Some developments had additional TDM requirements, while others did not. Additionally, in absence of a uniform policy, Plan Commission, Transportation Commission, and Common Council spent hours of deliberation on how many TDM measures were appropriate for a specific development. This created a difficult environment for developers, City staff, and elected officials. A consistent policy provides predictability and transparency for developers. A consistent documented policy allows elected officials to focus their attention and time on other pressing issues.

Figure 7 outlines historic references to TDM within the City of Madison Zoning ordinance.

Figure 7 - TDM references in Madison's Zoning Ordinance

CONDITIONAL USE

Give consideration to TDM measures and participation in a transportation management association. (MGO 28.183)

EMPLOYMENT CAMPUS DISTRICT

Requirement of a master plan for any rezoning submittal which needs to have a TDM plan with measurable goals, strategies, and actions to encourage non-SOV. The TDM plan would be managed by a property owners' association or other acceptable entity, which would need to provide annual implementation reports to the Traffic Engineer. (MGO 28.087)

MIXED USE CENTER DISTRICT

The City Traffic Engineer may require a TIA to determine the impacts of the District. A TDM plan may be required to resolve traffic and parking concerns. (MGO 28.066)

BIG BOX RETAIL (BY THE URBAN DESIGN COMMISSION)

Single retail business establishments of or over 40,000 sq.ft. with 100 or more full-time employees are required to have a TDM Plan (updated every 2 years) or participate in a TMA. Provide either a full priced monthly bus pass (Madison Metro), or at least 3 of the following to all employees: ridesharing/ carpool matching; preferred parking for ride sharers; secured bicycle parking, showers and lockers; employee commuting subsidies or awards; emergency ride home program; employer-subsidized bus passes; provision of real-time transit information; or other options to discourage SOV use. (MGO 33.24)

PLANNED DEVELOPMENT DISTRICT

A TDM plan may be required to resolve traffic and parking concerns. The Plan shall include measurable goals, strategies, and actions to encourage travelers to use alternatives to driving alone, especially at congested times of day. These could include carpools and vanpools; public and private transit; promotion of bicycling, walking and other non-motorized travel; flexible work schedules; parking management programs, etc. (MGO 28.098)

A number of TDM efforts currently occur within Madison. For instance, the University of Wisconsin-Madison Campus has adopted a state of the art TDM program and numerous employers also offer some form of TDM to their

employees. Some of the larger, more prominent developments with existing TDM plans include Madison College, UW Health, the Moxy Hotel, Archipelago Village and Madison Yards.

Figure 8 - TDM at the University of Wisconsin – Madison

BICYCLE INFORMATION

Wondering about the ins and outs of biking on campus? Look no further!

CARPOOL

Have some friends to drive with? We administer a carpool program for faculty and staff. Benefits available for small and large groups.

EMERGENCY RIDE HOME

The Emergency Ride Home (EHR) Program supplies emergency cab vouchers for employees who don't drive to campus.

SAFEWALK

SAFEwalk is a walking companion service available to all students, faculty, staff, and UW visitors! Call/text 608-262-5000.

BIKESHARE

Did you know UW, UW Health, and UW affiliate employees and students are eligible for discounted bikeshare memberships?

CARSHARE

Did you know there are cars to rent on campus? Zipcars are located throughout campus.

FLEX PARKING PROGRAM

Can you bike, bus, carpool, vanpool, or walk most of time? The Flex parking program is for those few times when driving is necessary.

VANPOOL

Large groups (8-15 people) can rideshare in a state-owned passenger van, sharing costs.

CAMPUS BUS

All things bus! Fare-free campus buses are coordinated by Transportation Services.

CUSTOM ROUTE PLANNING

Submit this form to get a customized transportation info based on your preferences and interests.

EMPLOYEE BUS PASS

Transportation Services administers an employee bus pass program, available at a greatly subsidized cost. Students can get passes through ASM.

UW-Madison is a national leader in campus-based TDM and has one the most successful and comprehensive TDM plan in Madison. It is a component of the UW-Madison Campus Master Plan, which is updated every 10 years. A Commuter Solutions unit has been set up, dedicated to TDM, with the goal to reduce the amount of SOV coming to campus. The measures that have been implemented are found in the image above.

Source: UW-Madison Facilities Planning

Some TDM-related initiatives exist at the regional level as well. The Greater Madison Metropolitan Planning Organization administers the RoundTrip platform, which provides commuter resources – such as carpool, vanpool, transit, and bike partner matching within Dane County – and the Wisconsin Department of Transportation administers the Rideshare, etc. program for commuters and employers in a 48-county area of central and southern Wisconsin and northern Illinois. Each of these programs seek to reduce congestion and pollution and provide commuters with travel options and personal transportation cost savings.

Figure 9 - Round Trip, GMMPO's Ridesharing Program



1.3 - Advantages of a citywide TDM program and ordinance

While previous TDM related requirements administered by various City agencies helped to limit traffic impacts from development, a codified TDM ordinance and program take TDM to another level in Madison. To that end, the City seeks to build upon its previous TDM practices by growing its current TDM program and ordinance. The current TDM program and ordinance were directly influenced by best practices and successful TDM programs implemented across the country, with overarching goals to administer a program that is fair, consistent, and evenly and predictably applied citywide.

Developers submitting for site plan review in the city are required through the TDM ordinance to submit a TDM plan as part of their final site plan approval, comprised of measures selected from a menu of options to meet TDM point requirements. TDM point requirements are be based on the project's land use, size, location, proposed parking capacity, and proximity to active transportation options and Madison Metro routes.

The citywide TDM program offers various advantages to prior TDM practices, specifically:

- ✓ CONSISTENCY Uniform requirements across Madison with targets based on project size and proposed parking capacity.
- ✓ CHOICE A menu of TDM measures, from simply installing wayfinding signs to providing a land-use mix.
- ✓ CLARITY Straightforward requirements and measure options through a simple online tool.
- ✓ **CONVENIENCE** Streamlined approval process for new or expanded buildings that minimizes the need for external assistance.
- ✓ **COMMUNICATION** Traffic-reducing elements of a project are summarized for the public and policymakers.

1.4 - National best practices

Throughout the United States, more communities are adopting TDM programs — choosing to address transportation needs and traffic impacts by managing travel demand instead of adding road capacity. Some of those communities which informed the program development process in Madison are shown in Figure 10 (next page). Refer to Appendix C for a matrix summarizing successful TDM program structures and requirements in some other cities across the country.

By implementing the program outlined in this document, Madison joins other leading cities and in many ways advance the state of practice in TDM, subsequently making progress toward its long-term goals related to sustainability and multimodal access.

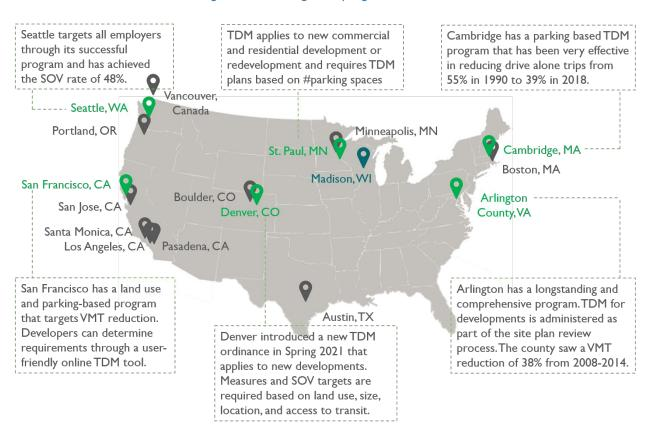
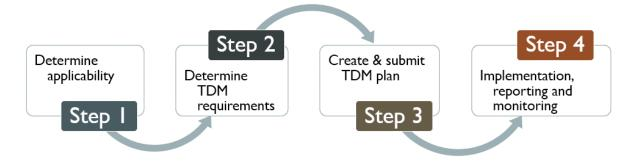


Figure 10 - Existing TDM programs reviewed

2. TDM PROCESS

The TDM process can be broadly divided into four steps, explained in detail below. Refer to Appendix B for hypothetical project examples illustrating how the program would work for different uses.



2.1 – Step 1: Determine Applicability

TDM applies to new and expanding developments seeking building permits with residential and/or non-residential uses (commercial, employment, institutional), or the addition a new or expanded parking facilities. Figure 11 lists out the size thresholds, exemptions, and eligible uses for each of the four broad land use categories.

Figure 11 - Land Use Categories and TDM Applicability

LAND USE CATEGORY	APPLICABILITY	ELIGIBLE USES (as defined in Madison's Zoning Code)
RESIDENTIAL	Applies to all proposed residential developments with 10 or more attached dwelling units, including residential components of mixed-use projects. Affordable housing projects are given some relaxation via point credits. Exemptions: - Uses with less than 10 DU	Multi-family dwelling; Adult family home; Community living arrangement; Cohousing community; Housing cooperative; Lodging houses, fraternities, or sororities; Dormitories; Assisted living, congregate care, skilled nursing facility
	- Uses with between 10-25 DU and a proposed parking ratio less than 1.0	
EMPLOYMENT	Applies to all employment uses with over 10,000 sq. ft. of floor area including offices, service centers, storage and distribution centers, industrial uses, etc., as given alongside. Exemptions: - Uses with less than 10,000 sq. ft. of floor area - Uses with between 10,000 - 25,000 sq. ft. of floor area and a proposed parking ratio less than 1.0 - Developments located in Employment Campus Districts with approved master plans - Warehousing uses are not exempt but warrant special consideration	Offices; Artist, photographer studio, etc.; Telecommunications center; Artisan workshop; Bottling plant; Wholesale establishment; Laboratories - research, development, and testing; Limited production, processing, and storage; Mail order house; Printing and publishing; Recycling collection center, drop-off station Industrial uses: Brewery; General manufacturing; Hazardous waste collection, storage or transfer; Light manufacturing; Recycling center; Asphalt, concrete batching or ready-mix plant; Concrete, asphalt and rock crushing facility; Extraction of gravel, sand, other raw materials; Motor vehicle salvage; Lumberyard
COMMERCIAL	TDM measures would be required only with respect to employees since the focus is on reducing employee SOV trips. Visitor/patron measures are optional and would get additional credit. Exemptions: - Uses with less than 40,000 sq. ft. of floor area and proposed parking less than 1.25 times their respective parking minimums (or base parking) - Daycare services including day care center, nursery school and animal daycare facilities	General retail; Animal boarding facility, kennel; Bank, financial institution; Business sales and services; Laundromat, self-service; Liquor store; Package delivery service; Payday loan business; Service business with or without showroom or workshop; Small appliance repair; Building materials; Drive-through sales and services, primary and accessory; Dry cleaning, commercial laundry; Furniture and household goods sales; Garden center; Greenhouse, nursery. Food services: Food and related goods sales; Catering; Coffee shop, teahouse; Restaurant; Restaurant-tavern; Restaurant-nightclub; Tasting rooms; Taverns; Brewpubs Recreational and entertainment: Health/sports club; Indoor recreation; Lodges, Private clubs, reception halls; Outdoor recreation; Theater, assembly hall, concert hall; Adult entertainment establishment, Adult entertainment tavern

LAND USE CATEGORY	APPLICABILITY	ELIGIBLE USES (as defined in Madison's Zoning Code)
Institutional	TDM measures would be required only with respect to employees since the focus is on reducing employee SOV trips. Visitor/student measures are optional and get additional credit. Exemptions: - Uses with less than 40,000 sq. ft. floor area and parking less than 1.25 times their parking minimums (or base parking). - Elementary and middle schools - Institutions with campus masterplans - Places of worship - Public safety facilities	Hotel/lodging: Bed and breakfast establishment; Hotel, inn, motel; Lodge Educational: Public and private high schools (Grade 9 and above); Arts, technical or trade schools; Colleges, universities Health: Clinic, medical, dental, or optical; Medical laboratory; Physical, occupational or massage therapy; Veterinary clinic, animal hospital; Hospital Others: Library, Museum; Recreation, community and neighborhood centers; Counseling, community services organizations

Leased parking does not count towards parking total, and may be eligible for TDM points under shared parking agreement.

Considerations for Mixed Use and/or Multitenant Developments

For mixed use or multitenant developments, TDM requirements are generally considered and met separately for each use or tenant space. However, uses may be considered together if mitigation measures for each use category are common across all uses or jointly between all uses. Measures being jointly implemented for the development can be counted towards the point target for each use, provided they are accessible for each use. Parking is allocated for all uses to determine use specific TDM targets. If parking is shared amongst the different uses, their respective parking ratio would be considered for determining their targets. For example, in a mixed use development, each use must have parking stalls allocated towards it to determine the ratio.

Because of the possibility for shared TDM amenities, <u>zoning certificate applicants</u> are generally responsible for ensuring TDM program compliance. Similar to building and zoning compliance issues, the zoning certificate applicant is responsible for non-compliance related to certification and/or recertification of TDM plans. These responsibilities and obligations may, however, be passed along to tenants in lease agreements.

For "white box" developments, or multitenant developments for which one more users have not yet been identified, the developer will be responsible for drafting and submitting the initial TDM plan. This plan should reflect the proposed or assumed occupant and contain mitigation measures demonstrating compliance with the plan. These can include both programmatic measures (which a potential tenant would be expected to implement) as well as infrastructure-based measures (which the developer would be responsible for implementing at that time).

2.2 – Step 2: Determine TDM Requirements

TDM requirements are assigned using a point-based system and depend on the development's land use(s), size, proposed parking capacity, and location. Further, measures related to transit and shared mobility will have their point values adjusted based on the proposed developments proximity to the service areas of those transportation options.

The TDM requirements for a proposed development can be determined by using the City-provided *Transportation Demand Management Plan Creation Tool* (Figure 12), an Excel-based spreadsheet that automatically generates the TDM requirement and based on the aforementioned characteristics of the proposed use. One can download the

spreadsheet at https://www.cityofmadison.com/transportation/initiatives/transportation-demand-management. The tool can be used to identify mitigation measures and demonstrate compliance with the TDM ordinance. Though the tool is used to derive TDM requirements and demonstrate compliance, an explanation of what the tool calculates is included for added clarity and transparency.

Land use has a direct impact on how size tiers are classified. Size tiers are defined differently for the four use categories – dwelling unit for residential uses, student enrollment for educational uses and floor area for all other non-residential uses. Parking ratios also vary across the different uses - for residential uses, the TDM requirements are based on the ratio of parking stalls per dwelling unit; for employment uses it depends on the number of stalls per 500 sq. ft. of floor area; and for commercial and institutional it depends on the ratio of proposed parking to use-specific parking minimums, or "base parking" (Refer to Appendix C or MGO 28.141 (4) (f) in Madison's Zoning code). A large building size, a high parking ratio, or the combination of the two would imply a higher TDM target for the development. For buildings in the lower size tiers, reducing parking ratios can eliminate TDM requirements entirely. TDM targets would range from 5 to 37 points for each use. Table 2 lists point value requirements based upon building size tier and parking ratio.

Once the raw TDM target have been determined, the value is multiplied by a location-based modifier. The location-based modifier seeks to acknowledge that different amounts of TDM measures are available and feasible within different locations of the city.




Figure 12- TDM Plan Creation Tool

As shown in the TDM Requirement Modifiers Map (Figure 14), projects located in the densest portions of the city are required to meet the highest TDM requirements. As development occurs further from the urban core, point requirements decline. To determine the final TDM target, the raw TDM target is multiplied by the modifier percentage shown in the map. For example, a project located on the Capitol Square with a raw TDM value of 20 would have a final TDM value of 20 ($20 \times 100\% = 20$). The same project, if located on the periphery would have a point value of 13 ($20 \times 65\% = 13$). The opportunity to implement mitigation measures and the effectiveness of those measures declines as a development occurs further from the downtown area.

Next, proximity to transit is considered to derive transit base points. As shown on the Transit Base Points map (Figure 11), projects are awarded base points for proximity to existing or planned transit service. For instance, projects that locate within ¼ mile of the planned bus rapid transit service area would receive 5 base points, those within the all-day transit service area would receive 3 base points, those within the peak-only service area would receive one base point, and those outside of the transit service network would not receive transit base-points. For projects located outside of the transit service area, the points provided for transit mitigation measures would be reduced by 50%. The aim of this modifier-and base-points approach is to incentivize developing within areas rich with transit access.

Finally, proximity to active and shared transportation modes, namely bike sharing and car sharing, is identified. Similar to transit, point values for measures related to car sharing and bike sharing services are reduced by 50% if the development is located more than ¼ mile from a station. For a current listing of Zip Car stations (Madison's car sharing service), visit https://www.zipcar.com/universities/university-of-wisconsin-madison. For a current listing of B-Cycle Stations (Madison's bike sharing service), visit https://madison.bcycle.com/.

Figure 13 - TDM Requirements for Different Land Uses

	SMALL	Low-Medium	MEDIUM	HIGH-MEDIUM	LARGE
RESIDENTIAL USES	10-25 DU	26-50 DU	51-100 DU	101-150 DU	> 150 DU
EMPLOYMENT USES	10,000 - 25,000 sq. ft.	25,001 -50,000 sq. ft.	50,001 - 100,000 sq. ft.	100,001 -150,000 sq. ft.	> 150,000 sq. ft.
PARKING STALLS PER					
DWELLING UNIT (DU) OR		Mitigation points required			
500 SQ. FT. FLOOR AREA					
< 0.5	no TDM	5	7	9	12
0.5 - 0.99	no TDM	9	12	15	17
1.0 - 1.49	12	15	17	19	22
1.5 - 1.99	17	19	22	25	27
2.0 - 2.5	22	25	27	29	32
2.5 +	27	29	32	35	37

	SMALL	Low-MEDIUM	MEDIUM	HIGH-MEDIUM	LARGE
COMMERCIAL USES	< 40,000 sq. ft.	40,001 - 100,000 sq. ft.	100,001 - 150,000 sq. ft.	150,001 -200,000 sq. ft.	> 200,000 sq. ft.
RATIO OF PROPOSED PARKING TO USE-SPECIFIC BASE PARKING (BP)		N	litigation points req	uuired	
Under PM	no TDM	5	7	9	12
1.00 - 1.24 TIMES BP	no TDM	9	12	15	17
1.25 - 1.49 TIMES BP	12	15	17	19	22
1.50 - 1.74 TIMES BP	17	19	22	25	27
1.75 - 2.00 TIMES BP	22	25	27	29	32
2+ TIMES BP	27	29	32	35	37

	SMALL	Low-Medium	MEDIUM	HIGH-MEDIUM	LARGE
EDUCATIONAL USES	< 500 students	501 - 1000 students	1001 - 2000 students	2001 - 5000 students	> 5000 students
INSTITUTIONAL USES	< 40,000 sq. ft.	40,001 - 100,000 sq. ft.	100,001 - 150,000 sq. ft.	150,001 -200,000 sq. ft.	> 200,000 sq. ft.
RATIO OF PROPOSED PARKING TO USE-SPECIFIC BASE PARKING (BP)	Mitigation points required				
Under PM	no TDM	5	7	9	12
1.00 - 1.24 TIMES BP	no TDM	9	12	15	17
1.25 - 1.49 TIMES BP	7	12	17	19	22
1.50 - 1.74 TIMES BP	12	17	22	25	27
1.75 - 2.00 TIMES BP	17	22	27	29	32
2+ TIMES BP	22	27	32	35	37

^{*} Floor area is defined in Madison's Zoning Code as the sum of the gross horizontal areas of the floors or parts of a building devoted to the use, measured from the exterior faces of the exterior walls or from the center line of walls separating two buildings. It does not include porches, garages, or space in a basement or cellar when used for storage or incidental uses.

^{**}For unspecified uses under commercial and institutional use categories, the parking minimum, or base parking, of the use with the highest parking requirement among all uses specified for the zoning district where the site is located, shall be used to calculate the ratio of proposed parking to base parking. (Refer to Section 28.141 – Table 28I-3 in Madison's Zoning code).

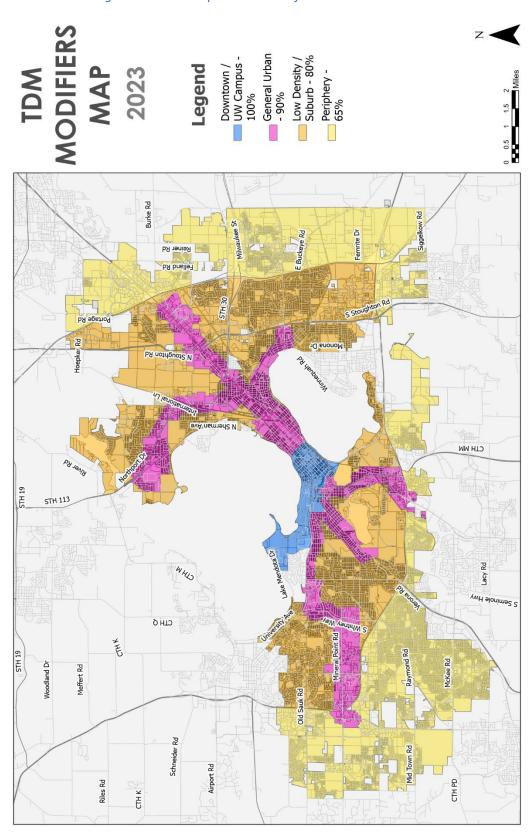


Figure 14 - TDM Requirement Modifiers Based on Location

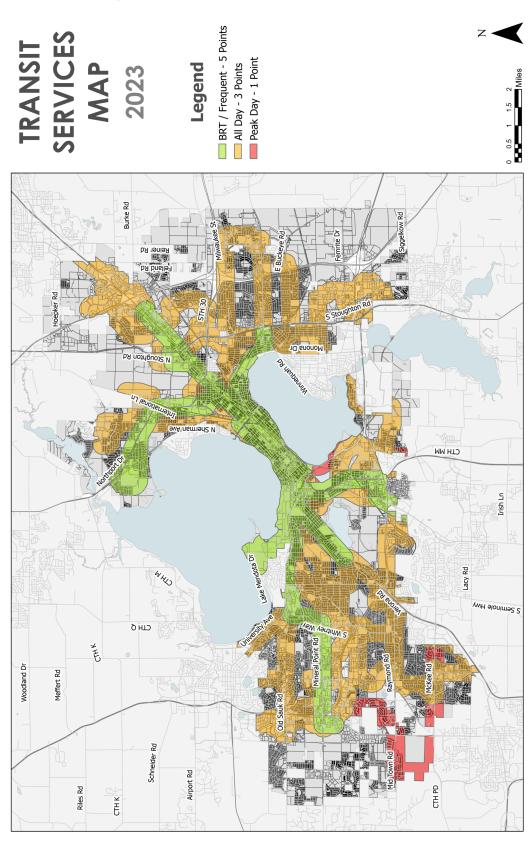


Figure 15 - Transit Service Base Points Based on Location

2.3 – Step 3: Create and Submit TDM Plan

The next step requires developers or building owners to choose TDM measures from a menu to meet the assigned point target. They would then need to prepare a TDM plan with descriptions of the selected measures and submit it for review and approval, along with a nominal fee to cover administrative review of the plan.

The TDM menu comprises of 43 measures in 9 categories – Active Transportation, Transit, Parking Management, Shared Mobility, Information & Communication, Delivery, Land Use, Employer Policies, and Other measures. Under each of these broad categories, there are multiple measures to choose from. Each measure is worth points ranging from one to ten, which are based on efficacy in reduction of vehicle miles traveled (VMT)³, documented best practices, cost of implementing the measure, and contextual relevance for Madison.

Figure 16 - TDM Measure Categories



³ California Air Pollution Control Officers Association (Aug 2010). *Quantifying Greenhouse Gas Mitigation Measures.* Retrieved from: http://www.capcoa.org/wp-content/uploads/2010/11/CAPCOA-Quantification-Report-9-14-Final.pdf

Some of the measures have their efficacy based on the location of the development and its proximity to existing transportation options. These measures include measures related to transit and shared mobility services included car and bike share systems. Selecting these measures when located without the service rea will result in the measures counting for half of their maximum point value. Further, some measures provide varying point values based on the level of investment provided in those measures (i.e. different point values depending on the amount of a transit pass subsidized by a building owner/lessee)

Some additional flexibility can be found in the "Other Innovative Measures" measure provided under the "Other Measures" category. Building owners can also propose any other TDM measure that is not on the list and propose a point value, based on the aforementioned rationale. They may then be awarded points at the discretion of City staff. Table 3 given below lists the measures included in the menu of TDM options. The next section explains each of these measure categories along with their respective options. Appendix A provides information on applicability, points, and compliance requirements for all the measures in the TDM menu.

Figure 17 - TDM Mitigation Measures

CATEGORY	MEASURE TYPE	MEASURE NAME	PTS
ACTIVE TRANSPORTATION	Infrastructure	Dedicated Access to Bike Parking	1
ACTIVE TRANSPORTATION	Infrastructure	Indoor covered bike parking near Entrance	1
ACTIVE TRANSPORTATION	Infrastructure	Bicycle Maintenance Facilities	1
ACTIVE TRANSPORTATION	Infrastructure	Clothes Lockers and/or Showers	1-2
ACTIVE TRANSPORTATION	Infrastructure	Secure Storage Room or Bicycle Lockers	2
ACTIVE TRANSPORTATION	Programmatic	Shared Fleet of Bicycles	2
ACTIVE TRANSPORTATION	Infrastructure	Improve Surrounding Pedestrian Infrastructure	1-4
ACTIVE TRANSPORTATION	Infrastructure	Improve Surrounding Bicycle Infrastructure	1-4
ACTIVE TRANSPORTATION	Infrastructure	Traffic Calming Measures	1-4
TRANSIT	Programmatic	Provide Free Two-Ride Bus Passes	2
TRANSIT	Programmatic	Sell Madison Metro passes	2
TRANSIT	Programmatic	Offer Subsidized Monthly Transit Passes OR daily passes	1-3
TRANSIT	Infrastructure	Fund transit facilities and amenities	1-4
Transit	Programmatic	Offer Complementary Monthly Transit Passes	7
PARKING	Programmatic	Carpool preferential or free parking	1
PARKING	Programmatic	Shared parking agreement	4
PARKING	Programmatic	Parking cash-out	10
PARKING	Programmatic	Unbundle Parking	10
PARKING	Programmatic	Market-rate Parking Fees	10
SHARED MOBILITY	Programmatic	Provide Shared Fleet of Vehicles	1
SHARED MOBILITY	Programmatic	Provide car share parking space	1
SHARED MOBILITY	Programmatic	Subsidized car-sharing memberships	2
SHARED MOBILITY	Programmatic	Offer complimentary Bikeshare membership or passes	2
SHARED MOBILITY	Programmatic	Emergency Ride Home program	2
SHARED MOBILITY	Programmatic	Provide a Shuttle bus	3
SHARED MOBILITY	Programmatic	Provide Vanpool	3

CATEGORY	MEASURE TYPE	MEASURE NAME	Ртѕ
SHARED MOBILITY	Infrastructure	Install a bike share station	6
Information	Programmatic	Marketing & informational campaign	1
Information	Infrastructure	Active Transportation Wayfinding, Maps, and Signage	1
Information	Infrastructure	Alternative Transportation Kiosk	1-2
DELIVERY	Programmatic	Delivery Supportive Amenities	1
DELIVERY	Programmatic	Package Drop-Off Area	2
DELIVERY	Programmatic	Provide VMT-Reducing Delivery Services	1
LAND USE	Infrastructure	Provide Affordable Housing at 30% of AMI	1-10
LAND USE	Infrastructure	Provide Affordable Housing at 60% of AMI	1-5
LAND USE	Infrastructure	Proximity to Public Transportation	1, 3, or 5
LAND USE	Infrastructure	Add to Land Use Mix	1-5
LAND USE	Programmatic	On-site Childcare Facility	4
LAND USE	Programmatic	Provide Other Specific Trip-reducing Service	1
EMPLOYER POLICY	Programmatic	Flexible Work Schedules	1
EMPLOYER POLICY	Programmatic	Teleworking / Work From Home	1
OTHER	Programmatic	Join a Transportation Management Association	3
OTHER	N/A	Other Innovative measures	1+
OTHER	N/A	Relief Points (for properties built or approved prior to effective date of TDM ordinance, issued at staff discretion)	1-5

^{*}Transit, Bikeshare, and carshare measures worth 50% if located outside of ¼ mile service area

2.4 – Step 4: Implementation, Reporting and Monitoring

Once the TDM plan is approved, building owners are required to implement the measures specified in their plans. Developments may also choose to enroll or participate in a Transportation Management Association for additional assistance with on-site TDM operations. The City will track and monitor program implementation and set reporting requirements for developments, to ensure compliance with their respective TDM plans.

TDM Plans shall be recertified bi-annually, by re-submitting a TDM plan spreadsheet, along with nominal administrative fee, to the Department of Transportation.

2.5 – Applicability of TDM Requirements to Existing Properties

TDM requirements are applicable to all existing structures within the City that are expanded **or** for which:

- Uses change from one primary use category to another (e.g. changing from employment to commercial use)
- Sub-uses change from one category to another (e.g. commercial retail to commercial restaurant)
- The total parking on the site is increased
- The primary structure in which the use takes place is expanded.
- The overall composition of uses on the site changes (e.g. a building with 50% employment and 50% commercial, becomes 60% employment and 40% commercial)

For all existing structures in which uses or sub-uses do not change, the structure is not expanded, parking is not modified, or the overall composition of uses on the site does not change, the TDM requirements outlined in this plan

would not apply. Further, sites in which prior uses are reactivated are not subject to TDM requirements unless the structure and/or parking are expanded to accommodate this reactivation of use.

2.6 – Appeals Process

For existing properties brought into the TDM program that are unable to meet the mitigation point requirements for either cost of physical constraint reasons, the applicant may appeal to the Department of Transportation staff review for relief from up to five mitigation points, which can be provided at the discretion of the staff member. These mitigation points should be considered a last resort, only provided if the applicant can demonstrate significant hardship, making meeting TDM requirements impractical. If the applicant wishes to appeal the staff mitigation point decision or requests further relief, they may request elevation of the relief request to the Transportation Commission

The applicant will be required to share the following information with the Transportation Commission: site information, required TDM mitigation point, proposed TDM mitigation measures, requested point reduction, rationale for reduction. The Transportation Commission will have the final determination on the point reduction. If staff and/or the Commission grant mitigation points reductions, these reductions will continue in perpetuity until uses are expanded, changed, or parking is modified.

APPENDIX A: TDM MENU & MEASURES

The following section describes the seven measure categories mentioned above, along with information on each of the 35 measures in the TDM menu.

A.1 – Active Transportation

The measures in this category seek to improve accessibility, safety, and convenience in making trips by active modes, i.e., walking and cycling. The eight measures listed ahead encourage enhanced access to bicycle parking, pedestrian and bike infrastructure improvements for better connectivity, traffic calming measures, provision of street furniture, and bike user facilities such as showers, lockers and repair/maintenance facilities, and use of bike share facilities by onsite users. These measures focus on planning and designing for pedestrians and bicyclists, which help improve "first mile" and "last mile" connectivity between transit stations and the origin/destination of trip makers.

Figure 18 - Active Transportation Measures

MEASURE NAME	Түре	CONSIDERATIONS & DESCRIPTION	PTS
DEDICATED ACCESS TO BIKE PARKING	Infrastructure	Provide a convenient and separate access to the bike parking area without stairs.	1
INDOOR COVERED BIKE PARKING NEAR ENTRANCE	Infrastructure	Locate the bike parking in a covered, indoor space, less than 100 feet from a building entrance.	1
BICYCLE MAINTENANCE FACILITIES	Infrastructure	Provide a bicycle maintenance station for on-site employees, tenants, residents and visitors. Tools and supplies should include at minimum: a bicycle pump, wrenches, a chain tool, tire levers, hex keys/ Allen wrenches, torx keys, screwdrivers, and spoke wrenches. Suggest including lubricants.	1
CLOTHES LOCKERS AND SHOWERS	Infrastructure	Provide showers and clothes locker for cyclists. One point for showers, one point for lockers.	1-2
SECURE STORAGE ROOM OR BIKE LOCKERS	Infrastructure	Provide secure storage room or bike lockers for secure, long-term storage of bikes. Suggest 1 locker for every 20 DUs or 30 employees.	2
SHARED FLEET OF BICYCLES	Programmatic	Provide an on-site shared fleet of free loner bicycles for use by residents/ employees. Recommend a fleet with at least 1 bicycle for every 10 DUs or 30 employees, with a minimum of 5 bikes.	2
IMPROVE SURROUNDING PEDESTRIAN INFRASTRUCTURE	Infrastructure	Improve pedestrian infrastructure (sidewalks, curb ramps, crosswalk, RRFB, etc.) on adjacent properties within 500 ft. of project consistent with City plans and ordinances and federal accessibility requirements. 1 point per 100ft of infrastructure, up to 4 total points.	1-4
IMPROVE SURROUNDING BICYCLE INFRASTRUCTURE	Infrastructure	Improve bicycle infrastructure (bicycle lanes, cycle tracks, new crossings, bike-ped paths, etc.) within 500 ft. of project consistent with City plans, ordinances, and federal requirements. One point per amenity or one point per 100 ft. of infrastructure, up to 4 points.	1-4
TRAFFIC CALMING MEASURES	Infrastructure	Install traffic calming measures such as speed humps and roundabouts. One point per small-dollar measure (e.g. pedestrian flags, temporary speed hump) and two points per large-dollar measure (e.g. RRFB, permanent speed hump). Must be located within 500 ft. of project and be consistent with City plans, ordinances, and federal requirements. One point per amenity or one point per 100ft of infrastructure, up to 4 points.	1-4

A.2 - Transit

The measures in this category are focused on encouraging the use of public transportation as an alternative to driving for all or a portion of a trip. These measures are programmatic and focus on subsidizing transit passes, pass validation, or selling Metro passes to residents and/or employees. Measures in this category are subject to the transit modifier and all properties located out of the transit service area are only eligible for 50% of the listed point values.

NOTE: As of 9/28/22, monthly transit passes cost \$1.40 per trip with a maximum cost of \$65.00 per month. If a pass is not used, purchaser is not charged.

Figure 19 - Transit Measures

MEASURE NAME	Түре	Considerations & Description	PTS
PROVIDE FREE TWO- RIDE PASSES	Programmatic	Provided two-ride passes for all residents, employees, or visitors that want them.	2
SELL MADISON METRO PASSES	Programmatic	Sell Madison Metro transit passes to visitors, patrons or students. All potential beneficiaries should be clearly informed about the availability of transit passes through appropriate signs or communication channels. Must verify eligibility with Metro Transit.	2
PROVIDE SUBSIDIZED MONTHLY TRANSIT PASSES	Programmatic	Offer subsidized monthly transit passes to employees/residents (one per DU or employee). 1 point per 25% subsidy, up to 75%.	1-3
FUND TRANSIT FACILITIES AND AMENITIES	Infrastructure	Build or fund transit facilities and existing or proposed stops including benches, trash receptacles, shelters, and real-time arrival screens. Up to 1 point per feature, up to a maximum of 4 points. Metro Transit must accept proposal prior to points being awarded.	1-4
PROVIDE COMPLEMENTARY TRANSIT PASSES	Programmatic	Offer complementary monthly transit passes to employees/residents (one per DU or employee).	7

A.3 – Parking Strategies

This category of measures is focused on discouraging trips made by private vehicles and limiting parking supply through the implementation of pricing measures such as unbundling the cost of a parking space from the cost of housing and/or not providing free parking as a benefit of employment. Priced parking encourages an individual to weigh the cost of parking against the cost of taking a sustainable transportation mode on a regular basis. There are also other measures, such as preferential parking for carpool vehicles, which seeks to incentivize HOV trips, and shared parking, which allows uses to jointly lower their parking capacity below the applicable parking minimums.

Figure 20- Parking Management Measures

Measure Name	Түре	Considerations & Description	PTS
CARPOOL PREFERENTIAL OR FREE PARKING	Programmatic	Provide free or preferentially sited parking for carpool vehicles for employees, shoppers, students, or others as applicable.	1
SHARED PARKING AGREEMENT	Programmatic	Keep parking capacity below the applicable base parking (parking minimum) by sharing parking or off-site parking arrangement with a nearby land use, or allow users at another land use to park on-site such that that facility has parking capacity below applicable base parking (parking minimums). May utilize City of Madison Parking garages.	4
PARKING CASH-OUT	Programmatic	Offer all employees the choice to forgo free parking for an in-lieu cash payment equal to the market rate cost of parking. Cannot be used in combination with unbundle parking or parking fees. Not applicable for Residential Developments. (Most appropriate in Suburban environments)	10
UNBUNDLE PARKING	Programmatic	Lease or sell parking separately from residential units or office spaces. Must be optional. Cannot be used in combination with parking fees or cash out.	10
MARKET-RATE PARKING FEES	Programmatic	Drivers must pay the full market value for parking. Properties offering validation not eligible for this strategy. Cannot be used in combination with cash out or unbundling. (Most appropriate in Urban environments)	10

A.4 – Shared Mobility

Shared Mobility Strategies encourage the use of a number of active and shared modes of transportation by actively subsidizing the use of modes outside of single occupancy vehicles. The measures listed ahead are focused on public transit (Metro Transit buses), vanpools and private shuttle services, and shared mobility services. Most measures are programmatic and would need to be maintained throughout the life of the project.

Figure 21 - Shared Mobility Measures

Measure Name	Түре	Considerations & Description	PTS
PROVIDE SHARED FLEET OF VEHICLES	Programmatic	Provide a shared vehicle available for use by employees or residents.	1
PROVIDE CAR SHARE PARKING SPACE	Programmatic	Contract with car-share provider (such as Zipcar) to place vehicles on site for use by car-share provider's customers.	1
OFFER SUBSIDIZED CAR-SHARING MEMBERSHIPS	Programmatic	Offer subsidized car-share memberships - covering the cost of membership, at a minimum) to every resident or employee for using car-share. Car-share vehicles must be located on-site or within a quarter-mile walking distance.	2
OFFER COMPLIMENTARY BIKESHARE MEMBERSHIP OR PASSES	Programmatic	Offer complimentary Bikeshare membership to each employee or building tenant that wishes to obtain one.	2
EMERGENCY RIDE HOME PROGRAM	Programmatic	Establish an Emergency Ride Home program for employees who do not drive to work. Contact the Greater Madison MPO RoundTrip program for assistance with program set up.	2
PROVIDE A SHUTTLE	Provide a complementary shuttle services for employees or re		3
Provide Vanpool	Programmatic	After ensuring that such a service is not duplicative of existing vanpool offerings (state Vanpool), establish and maintain a vanpool program for residents or employees. (Not applicable for residential uses)	
INSTALL A BIKE SHARE STATION	Infrastructure	Coordinate with the operator of the existing bike share network to pay for and install a bike share station within ¼ mile of the project.	6

A.5 – Information

This category of measures is focused on ensuring that residents, tenants, employees and visitors are well informed about the sustainable transportation options open to them. This can be done through programmatic measures such as organizing tailored marketing campaigns and informational events, providing information through employee orientations and resident-welcome packets, as well as infrastructural measures such as installing multimodal wayfinding signs and screens to provide real time information on transit or shuttle arrival times and availability of bike share bicycles at docking stations. These measures complement many of the other TDM measures included in the menu.

Measure Name	Түре	Considerations & Description	PTS
MARKETING & INFORMATIONAL CAMPAIGN	Programmatic	Provide informational material/brochures on TDM and various sustainable transportation options as part of a welcome packet/orientation packet. Organize at least one tailored promotional campaign annually.	1
ACTIVE TRANSPORTATION WAYFINDING, MAPS, & SIGNAGE	Infrastructure	Provide all-weather signs, maps, and wayfinding signage that indicate the direction of nearby alternative commute routes, bicycle and pedestrian paths, and nearby major destinations and amenities.	1
ALTERNATIVE TRANSPORTATION KIOSK	Programmatic	Install, operate, and maintain a kiosk providing alternative transportation information. The kiosk should contain, at a minimum, include bike route system maps, information about TDM programs, and transit system maps for one mitigation point. Adding a screen displaying real-time travel information for buses in the nearby vicinity adds an additional point. Bicycle Network Maps and Transit System Maps can be obtained at nocharge from the City of Madison. One point for carrying information, one additional point for real-time display.	1-2

Figure 22- Information Measures

A.6 – Delivery

Delivery services can reduce VMT by consolidating trips that would otherwise be made by made by a single-occupant vehicle. This can include the provision of package drop boxes or a package pick-up area for residential or employment uses, or by providing delivery services for businesses that are able to do so.

MEASURE NAME	Түре	Considerations & Description	PTS
DELIVERY SUPPORTIVE AMENITIES	Programmatic	Provide a secure area for receipt and temporary storage of deliveries (e.g. USPS, UPS, FedEx, and/or Amazon)	1
PACKAGE DROP-OFF AREA	Programmatic	Provide an area to drop off packages for acceptance (e.g. USPS, UPS, FedEx, and/or Amazon)	2
PROVIDE VMT- REDUCING DELIVERY SERVICES	Programmatic	Provide delivery services that reduce VMT from single-stop motorized deliveries. Qualifying services include deliveries by bicycle, on foot, or in a delivery vehicle that makes multiple stops.	1

Figure 23 - Delivery Measures

A.7 – Land Use

This category of measures is focused on improving the land use mix or providing trip-reducing uses as a means of reducing VMT. In addition, this category provides a varying number of points for locating within priority development areas – specifically those within close proximity to high-quality transit that can be depended upon for most daily trips. Further, it provides an incentive for providing affordable housing, as residents in affordable housing generate less VMT due to residents of affordable housing having increased transit dependency in comparison to residents of market-rate housing.

Figure 24- Land Use Measures

MEASURE NAME	Түре	CONSIDERATIONS & DESCRIPTION	PTS
PROVIDE AFFORDABLE HOUSING AT 30% OF AMI	Infrastructure	Provide affordable housing. 1 point is awarded for every 10 percent of units that are offered at or below 30 percent of Annual Median Income (AMI). Maximum of 10 points. Only applicable to residential developments.	1-10
PROVIDE AFFORDABLE HOUSING AT 60% OF AMI	Infrastructure	Provide affordable housing. One point is awarded for every 20 percent of units that are offered at or below 60 percent of Annual Median Income (AMI). Maximum of 5 Points. Only applicable to residential developments.	1-5
PROXIMITY TO PUBLIC TRANSPORTATION	Infrastructure	Locate development within close proximity (within a ¼ mile) to public transit service. 1 point for locating within the transit service area, 3 points for locating within the all-day service area, 5 points for locating within BRT/high frequency service area. (see map)	1, 3, or 5
ADD TO LAND USE MIX	Infrastructure	Provide two or more land uses onsite, allowing users to drive less. One point per additional use outside of the primary use. Maximum of 5 points.	1-5
ON-SITE CHILDCARE FACILITY	Programmatic	Establish an on-site daycare facility, to be used by residents or employees. Points are additive to land-use mix points awarded under LU-3.	4
PROVIDE OTHER SPECIFIC TRIP- REDUCING SERVICE	Programmatic	Provide any other trip-reducing service for building users, such as onsite food service for employees, pet-care service, laundry, playroom, dog walking/park, or a business center/co-working space.	1

A.8 – Employer Policy

The COVID-19 pandemic offered a glimpse into a future of remote work. At this time, it is yet to be determined whether employer policies such as flexible work schedules or the ability to telework increase or reduce VMT. Some studies suggest that employees may end up moving further from work or spurring numerous mid-day trips, causing them to commute further on days they do come into the office. Other studies suggest that VMT is reduced on the balance, even if more mid-day trips are present or employees relocated. As such, the policies are given modest point values with the intention of the values being adjusted as more information becomes available regarding the real-world impact of the policies.

Figure 25 - Employer Policy Measures

MEASURE NAME	Түре	Considerations & Description	PTS
FLEXIBLE WORK SCHEDULES	Programmatic	Provide at least 25% of employees the opportunity to beginning AND end work shifts outside of peak traveling hours. Not applicable to residential developments.	1
TELEWORKING / WORK FROM HOME	Programmatic	Provide at least 25% of employees the opportunity to work from home. Not applicable to residential developments.	1

A.9 – Other

This category offers some additional options to meet TDM requirements. Projects may receive three points for joining a City-approved Transportation Management Association. Building owners have the additional option to propose any other TDM measure that is not on the list. They may then be awarded points at the discretion of City staff. Owners may also seek additional relief for properties built or approved prior to the effective date of the TDM ordinance, as explained in Section 2.6.

Figure 26 - Other Measures

Measure Name	Түре	Considerations & Description	PTS
JOIN A TRANSPORTATION MANAGEMENT ASSOCIATION	Programmatic	Form or join a Transportation Management Association (TMA) to facilitate TDM activities such as marketing, outreach, and distribution services. Such TMA must be accredited by Madison Transportation Engineering and must provide services that meet or exceed requirements for those for relevant measures claimed by the building under this program	3
OTHER INNOVATIVE MEASURES	N/A	Provide measures not listed here. Points are awarded at the discretion of City staff.	1+
RELIEF POINTS	N/A	Relief Points (Only for properties built or approved prior to effective date of TDM ordinance, issued at staff discretion based on financial viability and space constraints)	1-5

APPENDIX B: HYPOTHETICAL PROJECT EXAMPLES

The following are a series of hypothetical project examples to demonstrate how point values would be applied to a variety of project types. Though these examples demonstrate how to calculate values manually, applicants shall use the City-provided TDM spreadsheet, which calculates requirements automatically and allows applicants to demonstrate compliance by identifying measures, and point values, using the tool.

B.1 – Residential Use

Step 1: Determine applicability

Project information

Property: 7400 block of Raymond Road

• Use: Residential (20 percent units at or below 60 percent of annual median income)

No. of DUs: 100

Proposed parking capacity: 150 stalls

Based on the information provided above, the proposed number of residential units is above the threshold of ten units. TDM requirements would be applicable under the residential use category.

Step 2: Determine TDM requirements

Based on the information provided, the project would fall under **Medium** size tier and the proposed parking rate per dwelling unit (DU) is **1.5 stall/DU**. Referring to the TDM target table for residential use given below the general point target for this type of use is 19 points.

	SMALL	Low- MEDIUM	MEDIUM	HIGH- MEDIUM	LARGE
RESIDENTIAL USES	10-25 DU	26-50 DU	51-100 DU	101-150 DU	> 150 DU
PARKING STALLS PER DWELLING UNIT (DU)			Mitigation point	s required	
< 0.5	no TDM	5	7	9	12
0.5 - 0.99	no TDM	9	12	15	17
1.0 - 1.49	12	15	17	19	22
1.5 – 1.99	17	19	22	25	27
2.0 - 2.5	22	25	27	29	32
2.5 +	27	29	32	35	37

After identifying the general point target for this type of use, the value is modified by the location of the project. The project is located within the periphery zone. As a result, the point value -22 – is multiplied by 65%, resulting in a score of **14 points**. The area is outside of the transit, car share, and bike share service areas and would be eligible for only 50% of the available points for these measures.

Step 3: Create and submit TDM plan

To meet the 14 points, the building owner can choose from other measures in the menu. Since it is an affordable housing project, it would also earn some points based on the percentage of affordable units. A sample list of measures that could be carried out to meet the target is provided below.

MEASURE TYPE	TDM MEASURES	POINTS ACHIEVED
Active Transportation	Dedicated Access to Bike Parking	1
Active Transportation	Bicycle Maintenance Facilities	1
Land Use	Provide Affordable Housing at 30% of AMI (20% of all units)*	2
Parking	Unbundle Parking	10
	TOTAL POINTS	14

^{*}Note that additional Affordable Housing % would garner more points.

Step 4: Implementation, reporting and monitoring

Pay a nominal review fee for administrative processing of the TDM application. Once the TDM plan is approved, building owners would be required to implement the measures specified in the plan. The City would monitor the implementation to ensure compliance with the plan and may set some reporting requirements.

B.2 – Employment Use

Step 1: Determine applicability

Project information

• Property: 100 block of E. Main Street

• Use: Office

• Floor area: 110,000 sq. ft.

Proposed parking capacity: 220 stalls

Based on the information provided above, TDM requirements would be applicable under the employment use category.

Step 2: Determine TDM requirements

Based on the information provided, the project would fall under **High-Medium** size tier and the proposed parking rate is **1 stall per 500 sq. ft. gross area.**

	SMALL	Low-Medium	MEDIUM	HIGH-MEDIUM	LARGE
EMPLOYMENT	10,000 -	25,001 -	50,001 -	100,001 -	> 150,000
	25,000 sq. ft.	50,000 SQ. FT.	100,000 sq. ft.	150,000 SQ. FT.	SQ. FT.
PARKING STALLS PER					-
500 SQ. FT. GROSS		Mi	tigation points requi	ired	
AREA					
< 0.5	no TDM	5	7	9	12
0.5 - 0.99	no TDM	9	12	15	17
1.0 - 1.49	12	15	17	19	22
1.5 - 1.99	17	19	22	25	27
2.0 - 2.5	22	25	27	29	32
2.5 +	27	29	32	35	37

After identifying the general point target for this type of use, the value is modified by the location of the project. The project is located within the downtown and campus zone. As a result, the point value -19 – is multiplied by 100%, resulting in a score of 19 points. The area is within of the transit, car share, and bike share service areas and would be eligible for 100% of the available points for these measures.

Step 3: Create and submit TDM plan

The project earns five points based on its location within the BRT service area. To meet the remaining ten points, the building owner can choose from other measures in the menu. A sample selection of measures to meet the target is provided below.

Alternative 1

MEASURE TYPE	TDM MEASURES	POINTS ACHIEVED		
Transit	Offer transit passes to all employees (75% subsidy)	3		
Information	Marketing & informational campaign	1		
Land Use	Proximity to Public Transportation (BRT)	5		
Parking	Parking Market-rate Parking Fees			
	TOTAL POINTS			

Alternatively, the developer could choose to reduce parking and take a different approach to SOV mitigation. A slight reduction in the number of stalls from 220 to 210 available would result in the TDM point requirements being reduced from 19 to 15. Under this scenario, the developer could pursue different avenues to meet TDM requirements.

Alternative 2

MEASURE TYPE	TDM MEASURES	POINTS ACHIEVED			
Transit	Complimentary Transit Passes for Employees	7			
Information	Marketing & informational campaign	1			
Information	Alternative Transportation Kiosk (w/real-time display)	2			
Land Use	5				
	TOTAL POINTS				

Step 4: Implementation, reporting and monitoring

Pay a nominal review fee for administrative processing of the TDM application. Once the TDM plan is approved, building owners would be required to implement the measures specified in the plan. The City would monitor the implementation to ensure compliance with the plan and may set some reporting requirements.

B.3 – Commercial Use

Step 1: Determine applicability

Project information

Property: 2100 block of Regent Street

Use: Grocery storeFloor area: 20,000 sq. ft.

• Proposed parking capacity: 65 stalls

Use-specific parking minimums, or base parking: 50 stalls (1 per 400 sq. ft.)

Based on the information provided above TDM requirements would be applicable under the commercial use category.

Step 2: Determine TDM requirements

Based on the information provided, the project falls under **Small** size tier. The ratio of the proposed parking to the use-specific base parking is **1.30** times the base parking. Referring to the TDM target table for commercial use given below, this project would need to achieve a **target of 12 points**.

	SMALL	Low- MEDIUM	MEDIUM	HIGH- MEDIUM	LARGE
COMMERCIAL	< 40,000 SQ. FT.	40,001 - 100,000 sq. FT.	100,001 - 150,000 sq. FT.	150,001 - 200,000 SQ. FT.	> 200,000 sq.
Ratio of proposed parking to use-specific Base Parking (BP)		Miti	gation points	required	
Under PM	no TDM	5	7	9	12
1.00 - 1.24 TIMES BP	no TDM	9	12	15	17
1.25 - 1.49 TIMES BP	12	15	17	19	22
1.50 - 1.74 TIMES BP	17	19	22	25	27
1.75 - 2.00 TIMES BP	22	25	27	29	32
2+ TIMES BP	27	29	32	35	37

After identifying the general point target for this type of use, the value is modified by the location of the project. The project is located within the general urban zone. As a result, the point value -12 – is multiplied by 90%, resulting in a score of 11 points. The area is within of the transit, car share, and bike share service areas and would be eligible for 100% of the available points for these measures.

Step 3: Create and submit TDM plan

The project earns three points for its proximity to all-day transit service. The remaining points could be met by a combination of measures, as is demonstrated in the table below.

MEASURE CODE	TDM Measures	POINTS ACHIEVED
Active	Dedicated Access to Bike Parking	1
Transportation		
Active	Secure Storage Room or Bike Lockers	2
Transportation		
Shared Mobility	Provide complimentary bikeshare membership or passes	2
Information	Alternative Transportation Kiosk	2
Land Use	Proximity to Transit Service (All-Day Service Area)	3
Delivery	Provide VMT-Reducing Delivery Services	1
TOTAL POINTS		11

Step 4: Implementation, reporting and monitoring

Pay a nominal review fee for administrative processing of the TDM application. Once the TDM plan is approved, building owners would be required to implement the measures specified in the plan. The City would monitor the implementation to ensure compliance with the plan and may set some reporting requirements.

B.4 - Mixed Use

Step 1: Determine applicability

Project information

Property: 2900 block of University Ave
 Use: Residential + Commercial (retail)

• No. of DUs: 50

Commercial Floor area: 10,000 sq. ft.

Proposed parking capacity: 110 stalls (residential: 70 stalls; commercial: 40 stalls)

• Retail parking minimum, or base parking: 25 stalls (1 per 400 sq. ft.)

Based on the information provided above, TDM requirements would be applicable separately under the residential and commercial use categories.

Step 2: Determine TDM Requirements

For residential use, the project falls under **Low-Medium** size tier and the proposed parking rate per dwelling unit (DU) is **1.4 stall/DU**. Referring to the TDM target table for residential use given below, this project would need to achieve a **target of 12 points**.

	SMALL	Low- Medium	MEDIUM	HIGH- MEDIUM	LARGE
RESIDENTIAL	10-25 DU	26-50 DU	51-100 DU	101-150 DU	> 150 DU
PARKING STALLS PER DWELLING UNIT (DU)	Mitigation points required				
< 0.5	no TDM	no TDM	no TDM	no TDM	no TDM
0.5 - 0.99	no TDM	no TDM	no TDM	no TDM	no TDM
1.0 - 1.49	12	12	12	12	12
1.5 – 1.99	17	17	17	17	17
2.0 - 2.5	22	22	22	22	22
2.5 +	27	27	27	27	27

After identifying the general point target for this type of use, the value is modified by the location of the project. The project is located within the general urban zone. As a result, the point value -12 – is multiplied by 90%, resulting in a score of **11 points**. The area is within of the transit, car share, and bike share service areas and would be eligible for 100% of the available points for these measures.

For commercial use, the project falls under **Small** size tier. The ratio of the proposed parking to the use-specific base parking is **1.60 times the base parking**. Referring to the TDM target table for commercial use given below, this project would need to achieve a **target of 17 points**.

	SMALL	Low- Medium	MEDIUM	HIGH- MEDIUM	LARGE
Commercial	< 40,000 sq. ft.	40,001 - 100,000 sq. ft.	100,001 - 150,000 sq. ft.	150,001 - 200,000 sq. ft.	> 200,000 sq. ft.
Ratio of proposed parking to use-specific base parking (BP)	Mitigation points required				
Under PM	no TDM	5	7	9	12
1 - 1.24 times BP	no TDM	9	12	15	17
1.25 - 1.49 times BP	12	15	17	19	22
1.50 - 1.74 times BP	17	19	22	25	27
1.75 - 2 times BP	22	25	27	29	32
2+ times BP	27	29	32	35	37

After identifying the general point target for this type of use, the value is modified by the location of the project. The project is located within the general urban zone. As a result, the point value -17 – is multiplied by 90%, resulting in a score of **15 points**. The area is within of the transit, car share, and bike share service areas and would be eligible for 100% of the available points for these measures.

Step 3: Create and submit TDM plan

Both uses within the project would receive five points for located within the BRT service area. Location-based measures such as proximity to transit service and a bike share station would give points to both the uses. Infrastructure-related measures such as building off-site pedestrian infrastructure and wayfinding signs would be counted for the both the uses as well. The residential use earns points for mixed use due to the presence of on-site retail use. Programmatic measures would earn points for one or both uses, based on whether they are directed towards residents and/or employees.

MEASURE CODE	TDM Meacures	POINTS ACHIEVED	
IVIEASURE CODE	TDM Measures	RESIDENTIAL	COMMERCIAL
Active Transportation	Improve Surrounding Pedestrian Infrastructure	2	2
Active Transportation	Bike work station – within residential garage	1	0
Active Transportation	Indoor Covered Bike Parking	1	1
Shared Mobility	Offer complimentary bikeshare membership or passes to employees	0	2
Shared Mobility	Offer subsidized car-sharing memberships	2	0
Shared Mobility	Emergency Ride Home Program	0	2
Information	Marketing & informational campaign	1	1
Information	Active Transportation Wayfinding, Maps, and Signage	1	1
Land Use	Add to Land Use Mix(two uses)	1	1
Land Use	Proximity to Public Transportation (BRT)	5	5
TOTAL POINTS		14 (more than needed)	15

Step 4: Implementation, Reporting and Monitoring

Pay a nominal review fee for administrative processing of the TDM application. Once the TDM plan is approved, building owners would be required to implement the measures specified in the plan. The City would monitor the implementation to ensure compliance with the plan and may set some reporting requirements.

APPENDIX C: Use Categories and Standards - Base Parking

1. Residential Uses

For all Residential uses, the base parking – 1 parking stall per dwelling unit – shall be applied to determine TDM requirements for the use.

2. Employment Uses

For all Employment uses, the base parking – 1 parking stall per 500sq – shall be applied to determine TDM requirements for the uses found below:

- Airport
- Animal husbandry
- Artisan workshop
- Asphalt, concrete batching or ready-mix plant
- Automobile storage and towing (excluding wrecked or junked vehicles)
- Bakery, wholesale
- Bottling plant
- Brewery
- Bus or railroad passenger depot, railroad or intermodal freight yard, motor freight terminal, railroad yard or shop, taxi or limousine dispatching, maintenance and storage
- Car wash
- Concrete, asphalt and rock crushing facility
- Contractor's yard
- Cultivation
- Electric power production
- Electric substations, gas regulator stations, telecommunications facilities, sewerage system lift stations, water pumping stations and other public utility uses
- Extraction of gravel, sand, other raw materials
- General manufacturing
- Hazardous waste collection, storage or transfer
- Intensive agriculture
- Laboratories research, development and testing
- Light manufacturing
- Limited production and processing
- Lumberyard
- Mail order house
- Motor vehicle salvage
- On-site agricultural retail, farm stand
- Printing and publishing
- Recycling center
- Recycling collection center, drop-off station
- Storage personal indoor facility

3. Commercial Uses

For all Commercial uses, the base parking to be applied to determine TDM requirements can be found below:

- Adult entertainment establishment, adult entertainment tavern:
 20% of capacity of persons
- Animal boarding facility, kennel: 1 per 400 sq. ft. floor area
- Animal daycare: 1 per 15 clients
- Auto convenience store: 1 per 1,000 sq. ft. of floor area
- Auto sales and rental: 1 per 1,000 sq. ft. floor area + 2 spaces per service bay, if any
- **Auto service station, body shop, repair station**: 1 per 2,000 sq. ft. of floor area excluding service bays + 2 spaces per service bay
- Bank, financial institution: 1 per 400 sq. ft. floor area
- Building materials: 1 per 1,000 sq. ft. floor area + 1 per 1,000 sq. ft. of outdoor sales, display
- Business sales and services: 1 per 400 sq. ft. floor area
- Catering: 1 per 2 employees
- Coffee shop, tea house: 15% of capacity of persons
- Drive-through sales and services, primary and accessory: 0 or as determined by Zoning Administrator
- Dry cleaning, commercial laundry: 1 per 2 employees
- Farmers' market: N/A
- Furniture and household goods sales: 1 per 1,000 sq. ft. floor area + 1 per 1,000 sq. ft. of outdoor sales, display
- Garden center, outdoor: 1 per 1,000 sq. ft. floor area + 1 per 1,000 sq. ft. of outdoor sales, display
- General retail: 1 per 400 sq. ft. floor area
- Greenhouse, nursery: 1 per 1,000 sq. ft. floor area + 1 per 1,000 sq. ft. of outdoor sales, display
- Indoor recreation: determined by Zoning Administrator (number employees & use characteristics)
- Laundromat, self-service: 1 per 400 sq. ft. floor area
- Liquor store: 1 per 400 sq. ft. floor area
- Lodge, private club, reception hall: 15% of the capacity of persons
- Mortuary, funeral home: 1 per 200 square feet of assembly area
- Outdoor recreation: determined by Zoning Administrator
- Outdoor uses, commercial: 1 per 1,000 sq. ft. of outdoor sales, display
- Package delivery service: 1 per 400 sq. ft. floor area
- Payday loan business: 1 per 400 sq. ft. floor area
- Post office: 1 per 400 sq. ft. floor area
- Restaurant: 15% of capacity of persons
- Restaurant-tavern, tavern, brewpub: 15% of capacity of persons
- Service business; service business with showroom or workshop: 1 per 400 sq. ft. floor area
- Small appliance repair: 1 per 400 sq. ft. floor area
- Theater, assembly hall, concert hall: 20% of the capacity of persons in the auditorium, or as established in Campus Master Plan (if applicable)

4. Institutional Uses

For all Institutional uses, the base parking to be applied to determine TDM requirements can be found below:

- Bed and breakfast establishment: 1 per 2 bedrooms in addition to requirement for dwelling
- Clinic, medical, dental or optical: 1 per 2 employees
- Health/sports club: 10% of the capacity of persons
- Hospital: 1 per 4 beds or based on a parking study or Campus Master Plan
- Hostel: N/A
- Hotel, inn, motel: .75 per bedroom
 Medical laboratory: 1 per 2 employees
- Physical, occupational or massage therapy: 1 per 2 employees
- Veterinary clinic, animal hospital: 1 per 2 employees

APPENDIX D: TDM PROGRAMS IN OTHER CITIES

Case Study #1: Arlington County, VA

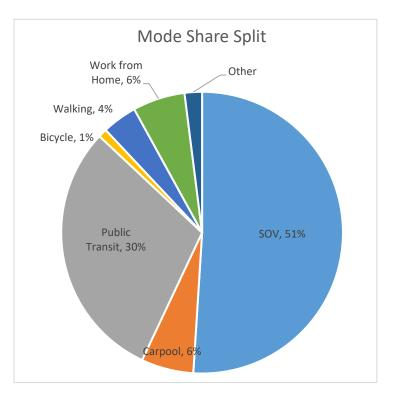
Demographics

Population: 236,842 **City Area**: 26 sq. mi.

Pop. Density: 9,110 pp. sq. mi.

Program Goal and Applicability

Arlington County Commuter Services was established as a TDM agency in 1989 to reduce traffic congestion, parking demand, promote HOV infrastructure and improve air quality and mobility which manages several TDM-related programs. TDM for Site Plans targets developers and property managers for large residential and commercial development. The underlying goal is to reduce SOV trips and change commuter travel habits in Arlington by offering more and better choices at the building level.



TDM requirements

TDM strategies must be laid out as site plan conditions, for adoption along with the site plan, required under the Administrative Regulations Governing the Submittal of Site Plans (A.R. 4.1).^{||}

Upon approval of their site plan and conditions, TDM plans are prepared by developers to lay out schedule and details about TDM strategies. The strategies are tailored to address the transportation impacts of the project, based on the TDM Policy Matrix (1990). This matrix provides a framework of requirements based on land use category (consistency with Arlington's General land use plan) and size classification. TDM plans also contain information about participation and funding, and each building must join a TMA and pay fees to said organization.

Reporting and Monitoring

Annual site visits are conducted by the Site Plans team and annual reports outlining the TDM activities must be submitted by the site plan building. Surveys of commuting patterns of on-site employees or residents are required at two-, five- and ten-year intervals and after the tenth year, the county may require data collection in five-year increments. Enforcement action up to and including referral to the Zoning Administrator and escalating fines, are allowed.

Case Study #2: Cambridge, MA iii

Demographics

Population: 118,925 **City Area:** 6.4 sq. mi.

Pop. Density: 18,601 pp. sq. mi.

Program Goal and Applicability

A Parking and Travel Demand Management Ordinance was adopted in 1998 and made permanent for developers in 2006. Participation is triggered when an owner of non-residential property proposes to add parking spaces above the registered number. The program has been credited for reducing driving by 10% and increasing transit use by 13%, as of 2017.

TDM requirements

The number of parking spaces determines TDM requirements. For projects with 5-19 spaces, Small

Work from Home, 7%

Sov, 27%

Walking, 24%

Public Transit, 29%

To 3 TDM measures from many options such as installing.

Mode Share Split

Project PTDM plans need to be prepared which require 3 TDM measures from many options such as installing showers and lockers, membership with a TMA and offering a financial incentive for walking or biking to work. For projects with 20 or more spaces Large PTDM Plans are required with SOV mode share commitment, a more comprehensive set of TDM measures and annual monitoring and reporting. Developers need to commit to reduce SOV rate for their development to 10 percent below the average rate for the census tract in which their development sits.

Reporting and Monitoring

Annual monitoring and reporting are required for Large Project PTDM Plan. The annual reporting consists of surveying building employees and patrons, counting car and bike parking spaces available every two years, and the status of implemented TDM measures. These are validated by the City through bi-annual driveway/lot utilization monitoring. The City may enforce and address non-compliance by charging \$10 per parking space per day until the trip reduction requirements are met and can shut down a non-compliant parking facility.

Case Study #3: Denver, COiv

Demographics

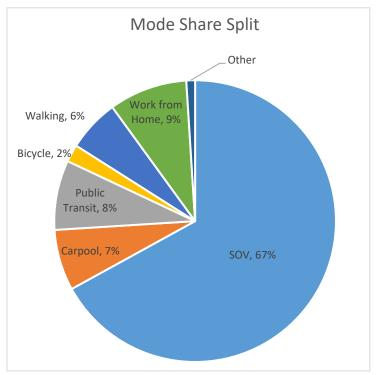
Population: 727,211 **City Area**: 153 sq. mi.

Pop. Density: 4,744 pp. sq. mi.

Program Goal and Applicability

Denver recently introduced a new TDM ordinance (in Spring 2021) for new development to help balance the demand on city transportation infrastructure by reducing vehicle trip generation and promoting utilization of the City's transit, bicycle and pedestrian infrastructure.

The ordinance establishes three development tiers by number of residential units or square feet of non-residential space – tier 0 properties are exempt; Tier 1 includes smaller developments (25-49 residential units, 25000-50000 sq.ft. non-



residential area); tier 2 includes larger developments (50+ residential units, 50000+ sq.ft. non-residential area).

TDM requirements

TDM plans have to be submitted as part of the Site Development Plans. Tier 1 properties have to assign a TDM coordinator, achieve a target SOV commute rate and implement infrastructure-based TDM measures. Tier 2 properties additionally need to implement programmatic measures, verify implementation of measures, and conduct a biennial commute survey.

The measures and SOV target rate required of developers correspond to the land use (residential, commercial & office, industrial), size tier geographic location, and access to high-capacity transit. SOV targets may vary and are generally lower in more dense areas.

Reporting and Monitoring

A pre-occupancy inspection will be conducted to verify construction of infrastructural TDM strategies. Annual reports are required to verify implementation of TDM strategies as per the approved TDM Plan. Tier 2 properties need to conduct biennial tenant surveys to ensure the Maximum SOV rate is being achieved.

In case of failure to implement TDM measures, the Certificate of Occupancy will not be issued. For programmatic strategies, a grace period of six months will be provided after issuance of the certificate, to demonstrate measure implementation.

Case Study #4: Pasadena, CAV

Demographics

Population: 141,040 **City Area**: 23 sq. mi.

Pop. Density: 6,143 pp sq. mi.

Program Goal and Applicability

The goal of Pasadena's Trip Reduction ordinance is to encourage alternative transportation modes and off-peak hours by implementing requirements of LA County MTA's Congestion Management Program. It applies to non-residential projects and non-residential components of mixed-use development based on floor area, and multi-family residential projects based on the number of residential units.

The TDM program is a condition of property ownership.

Work from Home, 7% Walking, 6% Public Transit, 7% Carpool, 4% SOV, 71%

TDM requirements

Transportation plans are required for smaller developments (25,000 sq. ft. – 75,000 sq. ft.) while TDM plans are required for larger developments (75,000 sq. ft. and above).

Developments are required to designate a minimum 10 percent of employee parking as preferential parking spaces for carpool and vanpool vehicles, provide employees with commuter-matching services and trip reduction information, provide bicycle parking facilities and/or other non-auto enhancements.

All projects must strive to meet an average vehicle ridership (AVR) of 1.5 starting after the first year. Projects located within a TOD area or downtown need to meet an AVR of 1.75 in 3 years.

Reporting and Monitoring

Annual TDM Status reports need to be submitted which require reporting on change in employees' means of transportation, average vehicle ridership calculations, vehicle counts, status of commuter facilities and incentives provided, as well as involvement in a TMA.

If the AVR requirement is not met, the City shall work with the owner to identify modifications to the TDM Program which are to be revised within 60 days. Other enforcement measures include proceedings to revoke approval of a TDM Plan, administrative penalty and a stop-work order.

Case Study #5: San Francisco, CAvi

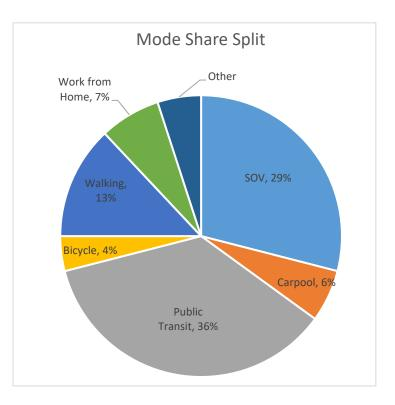
Demographics

Population: 881,549 **City Area**: 46.9 sq. mi.

Pop. Density: 18,795 pp. sq. mi.

Program Goal and Applicability

The goal is to reduce VMT generated in new development projects through a citywide TDM program established in the Planning Code (Section 169), effective since March 2017. Applies to all new multi-family residential or group housing developments over the threshold of 10 units; new non-residential development with 10,000 sq. ft. of occupied area; and change of use resulting in 25,000 or more occupied square feet of non-residential use, or properties applying for an increase in parking spaces. 100 percent affordable housing projects are exempt from the program.



TDM requirements

New development projects are required to develop a TDM plan that offers on-site infrastructure and programs to prioritize alternatives to driving alone according to a point-based system. There is no measurable performance goal such as a VMT or SOV mode-share target. Targets are established based on the land uses associated with the development projects (there are four established land use categories) and the number of accessory parking spaces proposed for the land use – the more parking that is created, the higher the point target for the development.

Developers need to choose from a menu^{vii} with 26 TDM measure options and a total of 68 sub-options, grouped into 8 categories – active transportation, car share, delivery, family, HOV, information & communication, land use and parking management. Points are awarded for the measures based on likelihood to achieve VMT reduction (derived from literature study/academic research).

Reporting and Monitoring

The program involves regular monitoring, inspections and required reporting from developers. Pre-occupancy staff visits are conducted to verify inclusion of all planned physical measures. An on-site TDM coordinator is required to be designated and regular reports documenting compliance need to be submitted. Enforcement and administration are managed by the Planning Department which collects an ongoing fee from approved projects to support the monitoring and reporting work.

Case Study #6: Santa Monica, CAviii

Demographics

Population: 90,401 City Area: 8.4 sq. mi.

Pop. Density: 10,743 pp. sq. mi.

Program Goal and Applicability

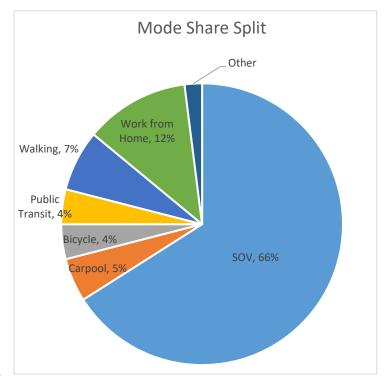
Santa Monica Municipal Code (Chapter 9.53) establishes a TDM ordinance that applies to both developers and all employers, except the very small ones with less than 10 employees.

TDM requirements

Employers need to strive to achieve, and developers of non-residential developments need to achieve the applicable AVR targets, which are defined separately for different land uses and locations (districts).

Developers need to submit a Developer TDM Plan if

they exceed 7500 sq. ft. floor area for non-residential use and 16 DUs for residential uses.



Employers with 10-29 employees need to submit Worksite transportation plans and those with 30 or more employees need to submit an Emission Reduction Plan (ERP) with mandatory parking cash out programs. The ERP requires four key elements: attending a class to become certified as an Employee Transportation Coordinator; survey of employees' commuting patterns; implementation of strategies to increase biking, walking, riding transit, and carpooling to the worksite; and payment of an annual transportation fee. Discounts are given to employers who successfully reduce drive-alone trips and meet the target vehicle reduction assigned by the City.

Reporting and Monitoring

Annual plans need to be submitted, indicating the amount of Mobile Source Emission Reduction Credits purchased or as part of the ERP, employers have to submit detailed reporting on the transportation habits of employees. This information is provided annually to the City of Santa Monica by completing plan forms.

Non-compliance strategies include revoking any approval of an ERP or WTP or revoking the business license held by any violator. Violating any provision of the Article of the Municipal Code shall be guilty of an infraction – and a fine or imprisonment may be possible

Case Study #7: Seattle, WAix

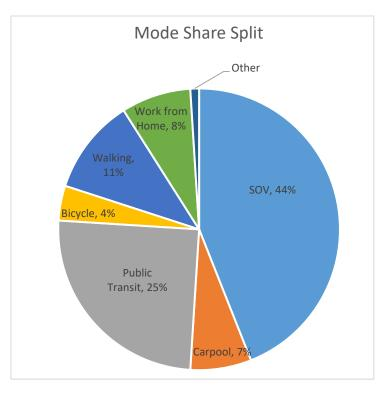
Demographics

Population: 753,655 City Area: 83.9 sq. mi.

Pop. Density: 8,987 pp. sq. mi.

Program Goal and Applicability

Washington state's 2006 Commuter Trip Reduction Efficiency Act requires its metro areas to reduce employee commute trips to large workplaces by car and per capita VMT. The TDM program in Seattle targets employers/ businesses with over 100 employees working at a single site between 9am – 6pm, to reduce employee commute trips. There is a separate Transportation Management Program for new commercial buildings with over 100,000 sq.ft. of gross area, that have smaller employers. Conditions are set as a part of the site development review process for them.



TDM requirements

Based on the number of employees.

Drive alone reduction goals established geographically calculated by dividing the total drive-alone trips by the total trips made to their location. TDM measures are divided into three categories and employers have to implement two strategies from each category.

Category A: Employee information and amenities – real time transportation information, flexible work schedule, employee shuttles, rideshare matching, bicycle parking facilities, guaranteed ride home.

Category B: Subsidies and modal support – transit subsidies, carpooling subsidies, vanpooling provision, Pre-tax transportation benefits.

Category C: Parking management – Increased charges for SOV parking, daily rate (rather than monthly), preferential HOV/ bicycle/ micro mobility parking, carshare parking, parking cash-out program.

Reporting and Monitoring

Each employer is required to have an Employee Transportation Coordinator (ETC) and conduct commuter surveys and submit biennial reports. If an employer does not appoint an ETC, distribute information, implement a program or survey employees as required, then the City of Seattle can levy a civil penalty of \$250 per day.

Case Study #8: St. Paul, MN*

Demographics

Population: 308,096 **City Area**: 52 sq. mi.

Pop. Density: 5,927 pp. sq. mi.

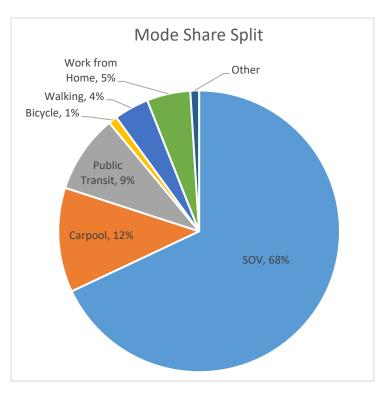
Program Goal and Applicability

The TDM requirements applies to commercial and residential development or redevelopment

TDM requirements

TDM applicability is based on the number of parking spaces in a new development. If the development exceeds the threshold of 100 spaces, a TDM plan is required to be submitted.

Each TDM Plan has several key components and requirements can vary based on the development location. A typical goal might be to have a 10



percent of trips made by bike, or 20 percent of trips made by transit. Five of the eight outlined strategies are recommended to be included in the plan which include measures related to rideshare programs and services, transit services and products, active transportation programs and infrastructure and promotional marketing and campaigns.

Reporting and Monitoring

Annual reports need to be submitted after the first and second year to the Zoning administrator to demonstrate 'good faith efforts towards implementing the TDM measures which should include follow up survey results, expenditures and TDM implementation evidence.

In case of failure to comply or submit a timely annual report, the security agreement (development's two-year TDM plan budget) is held for another year, after which it is released/ forfeited based on the administrator's assessment.

ⁱ Arlington Transportation Partners. *Arlington TDM for Site Plans program*. Retrieved from <u>arlingtontransportationpartners.com/programs/property-development/tdm-for-site-plans/</u>

^{II} Arlington County. *Administrative Regulation 4.1.* Retrieved from <u>arlingtonva.s3.amazonaws.com/wp-content/uploads/sites/31/2019/06/AdminReg4.1 May2019 FINAL.pdf</u>

iii Arlington Transportation Partners. Arlington TDM for Site Plans program. Retrieved from arlingtontransportationpartners.com/programs/property-development/tdm-for-site-plans/

development/tdm-for-site-plans/

Denver Department of Transportation and Infrastructure. Transportation Demand Management. Retrieved from

denvergov.org/Government/Departments/Department-of-Transportation-and-Infrastructure/Programs-Services/Transportation-Demand-Management

City of Pasadena. TDM requirements. Retrieved from cityofpasadena.net/transportation/community-mobility/transportation-demand-management/

vi San Francisco Planning Department. Standard for the Transportation Demand Management program. Retrieved from sfplanning.org/transportation-demand-management-program

vii San Francisco Planning Department. Appendix A – TDM measures. Retrieved from https://default.sfplanning.org/transportation/tdm/TDM Measures.pdf

viii City of Santa Monica. Transportation Demand Management. Retrieved from smgov.net/departments/pcd/transportation/employers/

ix Seattle Department of Transportation. *Commute Trip Reduction program*. Retrieved from <u>seattle.gov/transportation/projects-and-programs/programs/transportation-options-program/commute-trip-reduction-program</u>

^{*} Move Minnesota. *Transportation Demand Management: Build Capacity or Change Behavior*. Retrieved from movemn.org/transportation-demand-management-build-capacity-or-change-behavior/